

Wednesday, September 8, 2021

NOTICE: Meetings will be held electronically and in-person. To access and participate in meetings remotely, please call 641-939-8108 for Zoom meeting information.

- 1. 9:00 A.M. Call To Order Courthouse Large Conference Room
- 2. Pledge Of Allegiance
- 3. Approval Of Agenda
- 4. Approval Of Minutes

Documents:

09-01-2021 MINUTES.PDF 09-01-2021 CHAT LOG 1.PDF 09-01-2021 CHAT LOG 2.PDF

5. Approval Of Claims For Payment

Documents:

VENDOR PUBLICATION REPORT.PDF

- 6. Presentation By ISG Engineering
- 7. Utility Permits & Secondary Roads Department
- 8. Resolution To Publish Notice Of Letting For Lease Of Agricultural Land

Documents:

2021-09-01 IF AG LEASE.PDF

 Resolution To Enter 28E Between Hardin County And Marshall County For Asphalt Resurfacing Of County Highway S75

Documents:

2021 S75 AGREEMENT VER 1.PDF

10. Resolution Accepting Bid And Awarding Contract For Trail Projects NRT-C042(87)--9G-42 And TAP-R-C042(104)--8T-42

Documents:

PROJECT.PDF

11. Set Date & Time For Public Hearing On Deeding Roadways Within The Unincorporated Towns Of Abbott And Robertson

Documents:

ABBOTT RD ALLEY DEED DESCRIPTIONS.PDF ABBOTT TAX SALE 2021-MAP 8-19-21.PDF ROBERTSON ALLEY DEED DESCRIPTIONS.PDF ROBERTSON DEED MAP 2.PDF

12. Northeast Iowa Area Agency On Aging 28E Agreement

Documents:

28E AGREEMENT - NORTHEAST IOWA AREA AGENCY ON AGING.PDF

13. Proclamation – National Voter Registration Month

Documents:

NATIONAL VOTER REGISTRATION MONTH PROCLAMATION.PDF

14. Tax Abatement

Documents:

TAX ABATEMENT V2 - HOYTS.PDF

15. Recorder's Monthly Report

Documents:

RECORDERS MONTHLY REPORT.PDF

16. Sheriff's Monthly Report

Documents:

SHERIFFS MONTHLY REPORT.PDF

17. Changes Of Status - Secondary Roads

Documents:

CHANGES OF STATUS - SECONDARY ROADS.PDF

18. Changes Of Status - Sheriff's Office

Documents:

CHANGES OF STATUS - SHERIFFS OFFICE.PDF

- 19. Other Business
- 20. Adjournment/Recess

- 21. 9:30 A.M. Drainage Courthouse Large Conference Room
- 22. 10:00 A.M. Call To Order Courthouse Large Conference Room
- 23. Approval Of Agenda
- 24. Public Hearing: Animal Feeding Operation Construction Permit Schiller Site, Section 3, Alden Township

Documents:

SCHILLER CAFO CONSTRUCTION APPLICATION.PDF CHECKLIST FOR CAFO SCORING - NEW.PDF

- 25. Verify Proof Of Publication
- 26. Review Project
- 27. Written Comments
- 28. Public Comments

Documents:

CAFO HEARING COMMENT POLICY.PDF

- 29. Close Hearing
- 30. Adjournment

HARDIN COUNTY BOARD OF SUPERVISORS MINUTES – SEPTEMBER 1, 2021 WEDNESDAY - 9:00 A.M. COURTHOUSE LARGE CONFERENCE ROOM

Chair BJ Hoffman called the meeting to order. Also present were Supervisors Reneé McClellan and Lance Granzow; and Darrell Meyer, Michael Pearce, Marty Wymore, Jolene Pieters, Taylor Roll, Nancy Callaway, Pauline Lloyd, Mark Buschkamp, Machel Eichmeier, and Angela Silvey. Attending via Zoom: Becca Junker, Lori Kadner, JD Holmes, Matt Rezab, Connie Mesch, Elaine Loring, Tifani Eisentrager, Cheryl Lawrence, Rocky Reents, Carey Callaway, Angela De La Riva, Lisa Lawler, Kristi Swalve, Julie Duhn, Laura Cunningham, and Allison Munro.

The Pledge of Allegiance was recited.

McClellan moved, Granzow seconded to approve the agenda as posted. Motion carried.

Granzow moved, McClellan seconded to approve the minutes of August 16, 2021; August 18, 2021; August 19, 2021; and August 23, 2021. Motion carried.

McClellan moved, Granzow seconded to approve the August 20, 2021 and September 1, 2021 claims for payment. Motion carried.

Utility Permits: None.

Secondary Roads:

County Engineer Taylor Roll updated the Board on bridge projects and reported that two Secondary Roads employees will be retiring.

IFADC Update:

Mark Buschkamp, IFADC Executive Director, reported on business leads, developments, and visits; a Laborshed study to be conducted; and the state of labor and housing in the area.

Marty Wymore, Region 6 Executive Director, spoke about the Region 6 Housing Trust Fund, projects, and challenges, and the following action was taken:

McClellan moved, Granzow seconded that Resolution No. 2021-36, a Resolution to Approve the Region 6 Housing Trust Fund Hardin County Cash Contribution, be adopted. Roll Call Vote: "Ayes" McClellan, Granzow, and Hoffman. "Nays" None. Resolution No. 2021-36 is hereby adopted as follows:

RESOLUTION NO. 2021-36

A RESOLUTION TO APPROVE THE REGION 6 HOUSING TRUST FUND HARDIN COUNTY CASH CONTRIBUTION

Whereas the Region 6 Housing Trust Fund can annually apply for approximately \$337,295 of Iowa Finance Authority State Housing Trust Funds if the trust fund secures \$64,087 of local contributions, and

Whereas the per capita state share for Hardin County is \$62,332 if \$11,843 of local assistance is secured, and

Whereas the housing trust fund continues to seek applications for owner occupied housing improvements across the region which will be prioritized based upon housing needs, and

Whereas all the applicants must have annual incomes under 80% of the county median as determined by HUD.

NOW, THEREFORE, BE IT RESOLVED BY THE BOARD OF SUPERVISORS OF HARDIN COUNTY:

Section 1: Hardin County will provide \$11,843 of cash assistance in FY 2021/2022.

Approved this 1st day of September, 2021.

<u>/s/ BJ Hoffman</u> BJ Hoffman, Chair Board of Supervisors

Attest:

<u>/s/ Jolene Pieters</u> Jolene Pieters Hardin County Auditor

Where upon Board Member Granzow moved that the following resolution be adopted:

RESOLUTION NO. 2021-37

RESOLUTION TO PUBLISH NOTICE OF LETTING FOR LEASE OF AGRICULTURAL LAND

WHEREAS, the County has given notice of termination of the existing leases for the following agricultural land totaling approximately 151.5 acres, more or less, in two tracts, described as follows:

All of the E $\frac{1}{2}$ of the SW $\frac{1}{4}$ of Section 26, Township 88, Range 20 South of the Railroad; All of the W $\frac{1}{2}$ of the SE $\frac{1}{4}$ of Section 26, Township 88, Range 20 South of the Railroad, except Parcel A located in the SE $\frac{1}{4}$ of the SW $\frac{1}{4}$ and the SW $\frac{1}{4}$ of the SE $\frac{1}{4}$ as found in survey recorded as year 2000, document 1300 in the office of the Hardin County Recorder. The garden tract, the cemetery, the building site, the wildlife area enclosed by multiflora hedge, communications tower, wetland area and the seepage bed are excluded.

And

The NW $\frac{1}{4}$ of the NW $\frac{1}{4}$ of Section 29, Township 88 North, Range 19 West of the 5th P.M., Hardin County, Iowa.

WHEREAS, the County intends to lease this agricultural land to the highest bidder; and

WHEREAS, Iowa Code requires that notice of letting bids be published;

NOW THEREFORE, BE IT RESOLVED by the Board of Supervisors of Hardin County, Iowa, that the Hardin County Board of Supervisors shall take bids on lease of agricultural land described above herein; and the County Auditor shall publish notice the below notice:

NOTICE OF LETTING FOR LEASE OF AGRICULTURAL LAND BY HARDIN COUNTY, IOWA

To Whom It May Concern:

You and each of you are hereby notified that sealed cash rent bids will be received by the Hardin County Board of Supervisors for the cash rent lease of agricultural land in Hardin County, Iowa, containing 151.5 acres, more or less, in two tracts, described as follows:

All of the E $\frac{1}{2}$ of the SW $\frac{1}{4}$ of Section 26, Township 88, Range 20 South of the Railroad; All of the W $\frac{1}{2}$ of the SE $\frac{1}{4}$ of Section 26, Township 88, Range 20 South of the Railroad, except Parcel A located in the SE $\frac{1}{4}$ of the SW $\frac{1}{4}$ and the SW $\frac{1}{4}$ of the SE $\frac{1}{4}$ as found in survey recorded as year 2000, document 1300 in the office of the Hardin County Recorder. The garden tract, the cemetery, the building site, the wildlife area enclosed by multiflora hedge, communications tower, wetland area and the seepage bed are excluded.

And

The NW $\frac{1}{4}$ of the NW $\frac{1}{4}$ of Section 29, Township 88 North, Range 19 West of the 5th P.M., Hardin County, Iowa.

The sealed bids should be on a per acre basis. Said bids must be received in the Hardin County Auditor's Office, 1215 Edgington Avenue, Suite 1, Eldora, IA 50627, in a sealed envelope on or before 4:00 p.m. on October 19, 2021. The timely received bids will be opened at the Board meeting on October 20, 2021. The top five bidders then will be contacted by the Board with the top bid amount to allow the top five bidders to raise their bids at a meeting to take place later that day at 12:00 p.m., October 20, 2021 in the large conference room, Hardin County Courthouse, 1215 Edgington Avenue, Eldora, Iowa. Bids will be received in-person only; no phone or Zoom bids will be allowed. The lease will be awarded to the highest bidder.

The period of lease shall be for a term of two (2) years commencing on March 1, 2022 and ending on February 28, 2024, with the cash rent to be paid as follows: One-quarter due on or before April 1, 2022; one-quarter due on or before November 1, 2022; one-quarter due on or before April 1, 2023, one-quarter due on or before November 1, 2023. A copy of the lease document can be obtained from the Auditor's Office.

The Board reserves the right to reject any and all bids.

The motion was seconded by Board Member McClellan and after due consideration thereof, the roll was called and the following Board Members voted:

Ayes: Granzow, McClellan, and Hoffman Nays: none Absent: none Abstain: none

Whereupon, the Chair of the Board of Supervisors declared said Resolution duly passed and adopted this 1st day of September, 2021.

<u>/s/ BJ Hoffman</u> BJ Hoffman, Chair Board of Supervisors

Attest:

<u>/s/ Jolene Pieters</u> Hardin County Auditor

McClellan moved, Granzow seconded to approve the Application for Use of Courthouse Grounds submitted by the Eldora Public Library for a 9/11 Story Walk on the north and west lawn, planned for September 7-14, 2021. Motion carried.

Granzow moved, McClellan seconded to approve the promotion of Joshua Scott June to Jail Sergeant, at a rate of \$23.06/hour, effective 09/01/2021. Motion carried.

Granzow moved, McClellan seconded to approve the hiring of Jeffery Grego, part-time Transport Officer, at a rate of \$18.90/hour, effective 09/01/2021. Motion carried.

Other Business: None.

Granzow moved, McClellan seconded to adjourn. Motion carried.

At 11:30 a.m. the meeting was reconvened for a presentation on the Constitutional Sheriffs and Peace Officers Association (CSPOA). Present: Supervisors Hoffman, McClellan, and Granzow; CSPOA members Mike LaCoste, Gary Shawver, and Bruce Rafoth; Veronica Lungu; Nancy Callaway; Teresa Willems; Pauline Lloyd; Matt Rezab; David Roelfs; Michael Pearce; and Angela Silvey. Attending via Zoom: Allison Munro, Carey Callaway, Connie Mesch, Tifani Eisentrager, Julie Duhn, Becca Junker, Lori Kadner, Matt Jones, and McKenzie Burton.

Mike LaCoste, with We the People for Constitutional Sheriffs, presented on the "Constitutional County" concept and on "defending against domestic enemies". Gary Shawver read from a letter

written by Arizona's Mark Brnovich to Attorney General Merrick Garland regarding states' rights.

LaCoste encouraged the Board to pass a resolution designating Hardin County a "Constitutional County," as done in Lander and Elko County, Nevada, and to join the CSPOA.

Comments were received from Veronica Lungu about government overreach.

Teresa Willems and Dave Roelfs expressed support for a Constitutional County designation.

The meeting adjourned at 11:50 a.m.

BJ Hoffman, Chair Board of Supervisors Jolene Pieters Hardin County Auditor Chat Log from 9/1/2021

09:13:49 From Lisa Lawler to Everyone: Great update Mark! Can we hear from the County Economic Development Director as well? Chat Log from 9/1/2021

11:31:09 From Carey Callaway to Everyone:

If Mike could go to the podium, it's be helpful for those of us online. 11:35:39 From Julie Duhn to Everyone:

Sounds like political anarchy. Counties on their own?

11:36:51 From Julie Duhn to Everyone:

The Big Lie pushed now?

11:38:50 From Carey Callaway to Everyone:

Some might fine this site helpful as a reference: https://cspoa.org/

11:39:07 From Julie Duhn to Everyone:

Good grief. This is wacky.

11:42:19 From Julie Duhn to Everyone:

Check with Southern Poverty Law Center assessment.

11:49:01 From Julie Duhn to Everyone:

Didn't that Arizona sheriff Mack connected to militia groups?



-Payment Date Range: 09/08/2021 - 09/08/2021

Vendor Name	Vendor Number	Total Payments
Ahlers & Cooney-P.C.	61244V	7,255.00
Alden Public Library	649V	1,555.70
Alex-Teck	2245V	367.50
Alliant Energy	4253V	764.13
Barco Municipal Products	1046V	2,773.13
Bauer Built Tire, Inc	1609V	13,156.77
Black Hawk Sprinklers Inc.	62562V	225.00
Bowman and Miller-P.C.	61337V	8,800.00
Calhoun Burns and Associates Inc	5244V	1,563.16
Campbell Supply Co	620V	42.41
Camryn Grubic	100647	165.85
Center Associates	883V	273.00
Central Lock & Key, Inc	2316V	305.00
Cintas Corporation-Cincinatti	1545V	559.15
Cintas-Chicago	2475V	194.62
City of Ackley	3015V	106.74
City of Alden	512V	29.67
City of Eldora	510V	3,256.24
City of Hubbard	61554V	64.91
Coleman Moore Co.	63513V	14,000.00
Concrete Inc	3067V	16,970.26
ConvergeOne, Inc	2818V	2,421.31
Corporate Translation Services Inc dba Language Link	100375	13.51
Culligan	857V	546.45
Dennis Kramer, Landlord	63844V	200.00
D-Rob's Automotive Detailing	100920	545.00
Eichmeier Motor Co	100382	87.95
Eldora Hardware	2647V	18.98
Franklin County Auditor	100919	718.60
Galls Incorporated	1389V	233.00
GATR Truck Center	100679	122.56
Gehrke Quarries, Inc.	145V	8,679.44
Greenbelt Home Care	61807V	175.00
Grundy County Sheriff	1025V	73.00
Hampton Police Department	2581V	25.00
Hardin County Solid Waste & Recycling	4322V	35,933.75
Hardin County Treasurer	736V	1,006.00
Hazardous Waste Experts	2819V	423.00
Heart of Iowa	6335V	2,308.00
Iowa Falls Auto Body	5068V	1,000.00
Iowa Falls Fire Extinguisher	228V	1,865.00
Iowa Prison Industries	809V	561.00
Iowa Regional Utilities AssocNewton	62036V	287.99
ISAA	4674V	325.00
ISSDA	62103V	125.00
Jennie L Wilson-Moore	100109	258.30
Johnson County Medical Examiner Dept.	100921	569.05
LaVelle Lawn Care LLC	63690V	2,430.00
Lawson Products Inc	5826V	1,233.33
Linn Adams	9245E	40.00
Mainstay Systems Inc	60994V	2,896.00
Martin Marietta Aggregate	4141V	3,149.60
Matthew D. Ireland	100804	382.00
Mend Correctional Care PLLC	2724V	10,838.39
Mid-America Publishing Corp	62056V	68.04

Vendor Publication Report		Payment Date Range: 09/08/2021 - 09/08/2021
Vendor Name	Vendor Number	Total Payments
Murphy Tractor & Equipment Co., Inc	2286V	259.81
Napa Auto Parts Ackley	869V	101.96
NAPA Auto Parts Eldora	617V	1,298.29
NRP of Iowa LLC	100260	7,585.52
Paul Martin	100629	150.00
Petroblend Corp.	1219V	2,822.86
Premier Office Equipment, Inc.	62320V	125.78
Professional Office Services Inc	100426	6,123.34
Quality Automotive Inc	61237V	40.50
Radcliffe Telephone Co	4207V	313.57
RC Systems- Waterloo Office	2077V	8,962.66
Schumacher Elevator Co.	2130V	524.92
Secretary of State	2116V	2,102.28
Sherry L Simons	552E	13.50
Speck Electric	63534V	396.00
Storey Kenworthy	61798V	128.89
Summit Food Service LLC	2332V	4,579.58
Theisens	6220V	399.66
Times Citizen	538V	286.68
Truck Center Companies East LLC	100823	601.80
U.S. Cellular	62000V	674.90
Veridian Credit Union	63561V	102.72
Verizon Connect	100836	418.80
Verizon Wireless	63648V	2,148.22
Verlyn Mensing	100703	400.00
VISA	150V	3,548.58
Walmart Community/Capital One	62446V	487.64
Webster County Auditor	1809V	764.76
Windstream	84V	212.89
Youth & Shelter Services Inc	1896V	2,519.10
Yulisa Garibay	100887	400.00
Z & Z Glass	62420V	135.00
Ziegler Incorporated	1463V	263.06
	Grand Total: 200,880.	76

BJ Hoffman, Chair Board of Supervisors Jolene Pieters Hardin County Auditor

RESOLUTION TO PUBLISH NOTICE OF LETTING FOR LEASE OF AGRICULTURAL LAND

WHEREAS, there are no existing leases for the following agricultural land totaling 8.25 acres, more particularly described as follows:

The SW ¼ of the SE ¼, except the north 225 feet, the west 830 feet, and the south 250 feet, of Section 17, Township 89 North, Range 20 West of the 5th P.M., Hardin County, Iowa.

WHEREAS, the County intends to lease this agricultural land and provide access to the highest bidder; and

WHEREAS, Iowa Code requires that notice of letting bids be published.

NOW, THEREFORE, BE IT RESOLVED by the Board of Supervisors of Hardin County, Iowa, that the Hardin County Board of Supervisors shall take bids on lease of agricultural land described above herein; and the County shall publish notice the below notice:

NOTICE OF LETTING FOR LEASE OF AGRICULTURAL LAND BY HARDIN COUNTY, IOWA

To Whom It May Concern:

You and each of you are hereby notified that sealed cash rent bids will be received by the Hardin County Board of Supervisors for the cash rent lease of agricultural land in Hardin County, lowa, containing 67.0 acres, 6.0 acres tillable, more particularly described as follows:

The SW ¼ of the SE ¼, except the north 225 feet, the west 830 feet, and the south 250 feet, of Section 17, Township 89 North, Range 20 West of the 5th P.M., Hardin County, Iowa.

The sealed bids should be on a per acre basis. Said bids must be received in the Hardin County Auditor's Office, 1215 Edgington Avenue, Suite 1, Eldora, IA 50627, in a sealed envelope on or before 4:00 p.m. on October 14, 2021. The timely received bids will be opened at the 9:00 a.m. Board meeting on October 20, 2021. The top five bidders then will be contacted by the Board with the top amount to allow the top five bidders to raise their bids at a meeting to take place later that day at 12:00 p.m., October 20, 2021 in the large conference room, Hardin County Courthouse, 1215 Edgington Avenue, Eldora, Iowa.

The period of lease shall be for a term of four (4) years commencing on March 1, 2022 and ending on February 28, 2026, with the cash rent to be paid as follows: one-quarter due on or before April 1, 2022; one-quarter due on or before April 1, 2023; one-quarter due on or before April 1, 2024; one-quarter due on or before April 1, 2025. A copy of the lease document can be obtained from the Auditor's Office.

The Board reserves the right to reject any and all bids.

PASSED AND APPROVED this 8th day of September, 2021.

HARDIN COUNTY BOARD OF SUPERVISORS

ATTEST:

BJ Hoffman, Chair

HARDIN RESOLUTION NO._____ MARSHALL RESOLUTION NO._____ ENTER 28E BETWEEN HARDIN COUNTY AND MARSHALL COUNTY ON ASPHALT RESURFACING OF COUNTY HIGHWAY S75

WHEREAS, THIS AGREEMENT made and entered into this ____day of_____, 2021, by and between Hardin County, Iowa, (hereinafter "Hardin"), and Marshall County, Iowa, (hereinafter "Marshall"), WITNESSETH:

WHEREAS, the Parties hereto are separate governmental units within the State of Iowa as defined by Section 28E.2, Code of Iowa; and

WHEREAS, Section 28E.3, Code of Iowa, provides that any power or powers, privileges or authority exercised or capable of exercise by a public agency of the State of Iowa may be exercised and enjoyed jointly by a public agency of the State of Iowa having such power or powers, and

WHEREAS, both Parties are responsible for maintaining the public streets and highways within their respective jurisdictions; and

WHEREAS, the Parties hereto are in agreement authorizing Hardin to administer and submit for letting of contract documents for the asphalt resurfacing of County Highway S75 (hereinafter "Project") through both jurisdictions' individual Farm to Market Account on behalf of both Parties.

NOW, THEREFORE, IT IS HEREBY MUTUALLY AGREED by and between the parties hereto as follows:

- 1. Hardin will administer said project and will be the contracting authority per Iowa Dept. of Transportation, on behalf of Hardin and Marshall. Said project is anticipated for construction in 2022.
- 2. Project is located on County Highway S75 from County Highway E18 (Marshall) north to 310th Street (Hardin).
- 3. Each county's Farm-to-Market account shall be responsible for their portion of material costs, divided by the county line. This shall be designated through separate divisions and project numbers on the project plans, as well as separate pay vouchers with the Office of Finance.
- 4. Hardin shall be responsible for performing all planning and contracting administration of the project without reimbursement.
- 5. Each county shall be responsible for all survey, engineering, and inspection in their respective counties.
- 6. Hardin and Marshall agree to save and indemnify and keep harmless, each other against all liabilities, judgements, costs, and expenses which may in any way come against either County or which in any way result from carelessness, neglect, omissions, or any acts of either party or its agents, employees, or workmen in any respect whatsoever.
- 7. Each party to this Agreement warrants that the execution of the Agreement, in two original copies, has been authorized by the Board of Supervisors of Hardin and Marshall.

- HARDIN COUNTY -

- MARSHALL COUNTY -

BJ Hoffman, Chairperson Hardin County Board of Supervisors

ATTEST:

Hardin County Auditor

David Thompson, Chairperson Marshall County Board of Supervisors

ATTEST:

Marshall County Auditor

RESOLUTION 2021-____

WHEREAS, the Board of Supervisors, hereafter referred to as "the Board", believes the Iowa River's Edge joint trail projects NRT-C042(87)--9G-42 and TAP-R-C042(104)--8T-42, hereafter referred to as "the project" is in the best interest of Hardin County, Iowa, and the residents thereof. The project is defined as bridge rehabilitation and concrete paving; and

WHEREAS, the Board has sought appropriate professional guidance for the concept and planning for the project and followed the steps as required by the Code of Iowa for notifications, hearings, and bidding/letting; and

WHEREAS, The Board finds this resolution appropriate and necessary to protect, preserve, and improve the rights, privileges, property, peace, safety, health, welfare, comfort, and convenience of Hardin County and its citizens, all as provided for in and permitted by section 331.301 of the Code of Iowa; and

IT IS THEREFORE RESOLVED by Board to accept the bid from Jasper Construction Services, Inc. in the amount of \$1,847,131.75 and awards the associated contract(s) to the same;

BE IT FURTHER RESOLVED that all other resolutions or parts of resolutions in conflict with this resolution are hereby repealed. If any part of this resolution is adjudged invalid or unconstitutional, such adjudication shall not affect the validity of the resolution or action of The Board as a whole or any part thereof not adjudged invalid or unconstitutional. This resolution shall be in full force and effect from and after the date of its approval as provided by law; and

BE IT FURTHER RESOLVED by the Board of Supervisors of Hardin County, Iowa, that after receiving the necessary contract documents, including but not limited to, the contractor's bond and certificate of insurance, Taylor Roll, the Engineer for Hardin County, Iowa, be and is hereby designated, authorized, and empowered on behalf of the Board of Supervisors of said County to execute the contracts in connection with the afore awarded construction project let through the DOT for this county.

Dated at Eldora, Hardin County, Iowa, this <u>8th</u> day of <u>September</u>, <u>2021</u>.

Board of Supervisors of Hardin County, Iowa

ATTEST:

Ву _

County Auditor

SEAL

Abbott Deed Descriptions, / Map 8/19/21

Maple Grove Investments Inc.

1) A 20 foot-wide (north-south) alley lying west and adjacent to lots 1 through 6 in block 11, located in the unincorporated town of Abbott, Hardin County, Iowa.

OHP 1, LC

- 2) East 160 feet of First Street lying between block 10 and 11, located in the unincorporated town of Abbott, Hardin County, Iowa.
- 3) A 20 foot-wide (north-south) alley lying west and adjacent to lots 1 through 6 in block 10, located in the unincorporated town of Abbott, Hardin County, Iowa.
- 4) East half of Johnson Street lying west and adjacent to lots 7 through 10 in block 10, and the east half of Johnson Street lying west and adjacent to Second Street, located in the unincorporated town of Abbott, Hardin County, Iowa.
- 4A) Second Street lying south and adjacent to lot 7, block 10, located in the unincorporated town of Abbott, Hardin County, Iowa.

Abby Trust

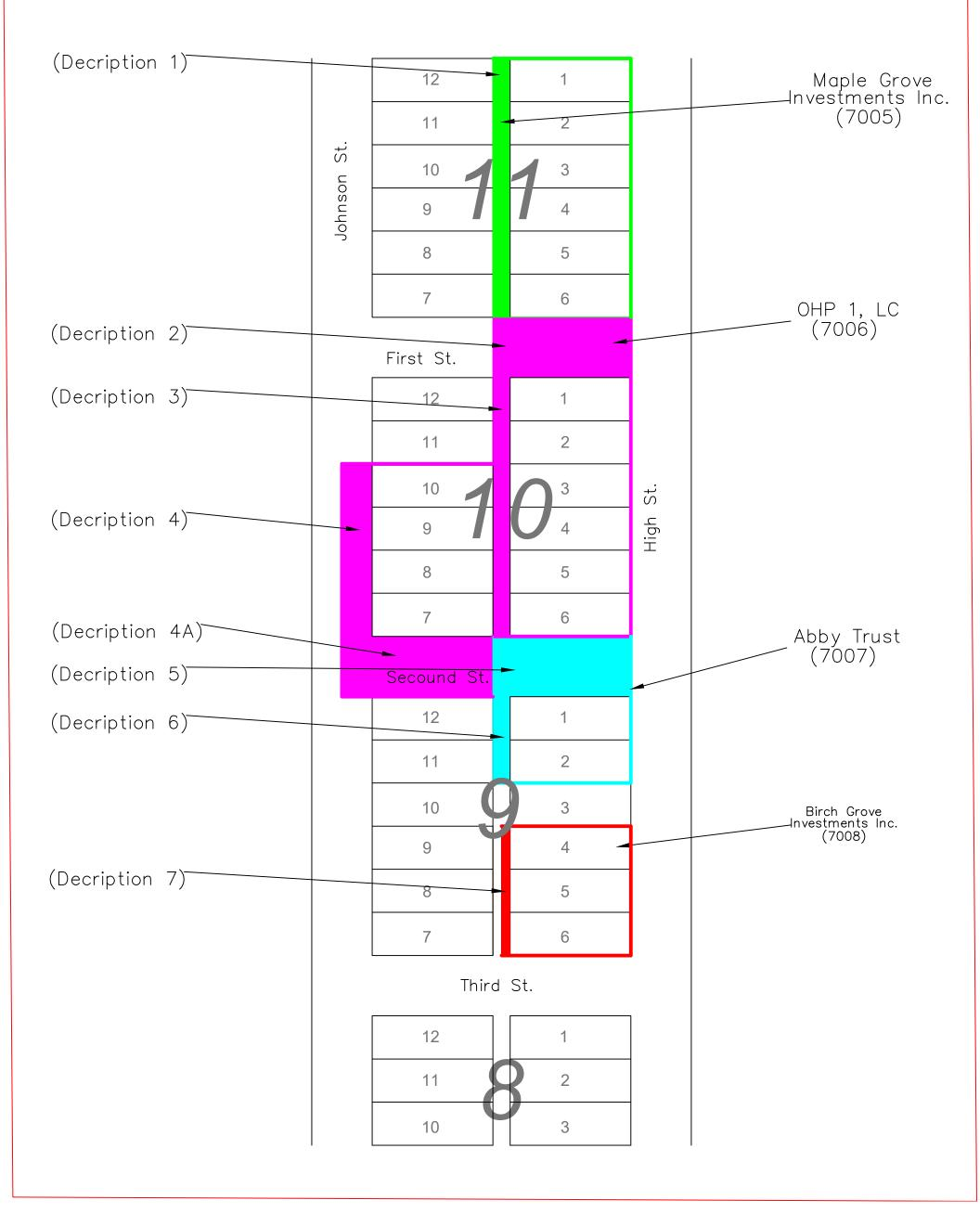
- 5) East 160 feet of Second Street lying between blocks 9 and 10, located in the unincorporated town of Abbott, Hardin County, Iowa.
- 6) A 20 foot-wide (north-south) alley lying west and adjacent to lots 1 and 2 in block 9, located in the unincorporated town of Abbott, Hardin County, Iowa.

Birch Grove Investments Inc.

7) East half of a 20 foot-wide (north-south) alley lying west and adjacent to lots 4,5,6 in block 9, located in the unincorporated town of Abbott, Hardin County, Iowa.

A Portion of Abbott Plat

PROPOSED DEEDS TO STREETS & ALLEYS FOR TAX SALE

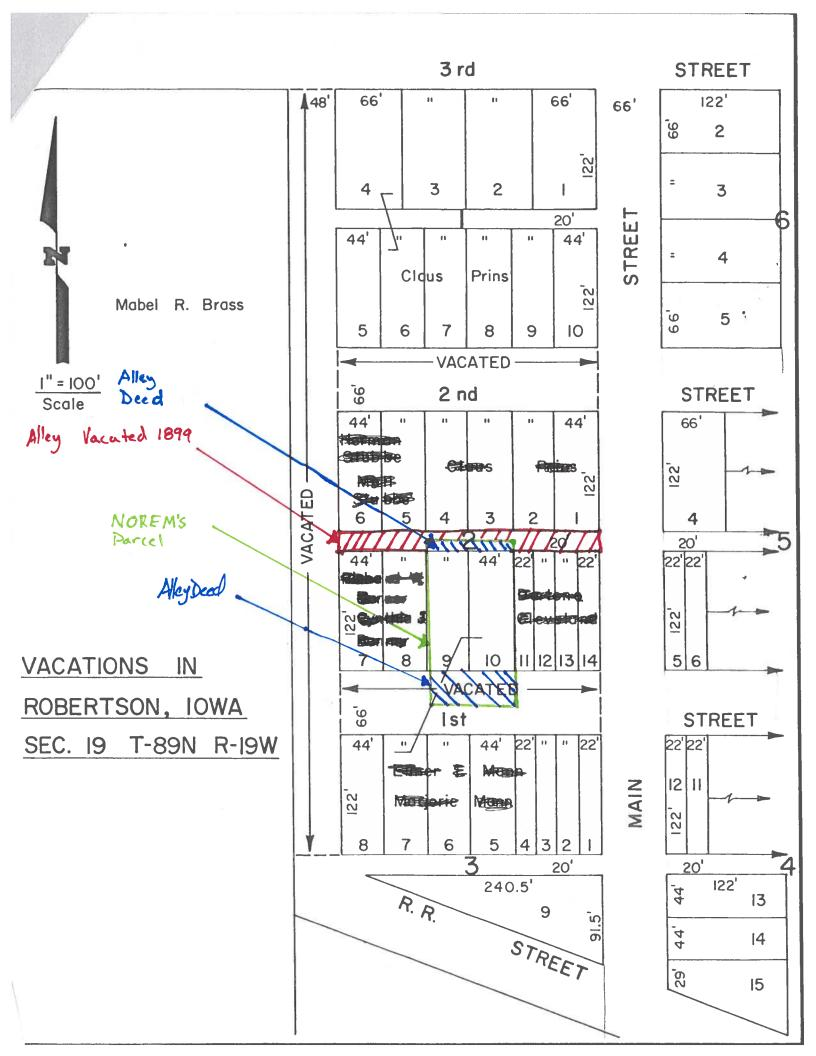


Robertson Alley Deed Descriptions

Dona Allen LLC.

The South half of a 20 foot-wide (east-west) alley laying north and adjacent to lots 9 and 10 in block 2, located in the unincorporated town of Robertson, Hardin County, Iowa.

The North half of First Street adjacent to lots 9 and 10 in block 2, located in the unincorporated town of Robertson, Hardin County, Iowa.





Serving Northeast Iowa with regional offices in Decorah, Dubuque, Marshalltown, and Waterloo

August 27, 2021



AUG 3 0 2021

HARDIN COUNTY AUDITOR

BJ Hoffman Chairperson Hardin County Board of Supervisors 1215 Edgington Avenue Eldora, IA 50627

Dear BJ,

My purpose in writing stems from an opinion that came out of the State Auditor's office dealing with private non-profit organizations and the concerns about how cities, counties, and other governmental entities are ensuring the public use of funds distributed to these organizations, along with a recommendation for the use of contracts, like 28E agreements.

To that end, I have engaged Auditor Sands in a conversation about how NEI3A might partner with our 18-county service area and assist all of those who have been so generous with our agency while ensuring that our partnership with all our county supporters is clearly documented through a contract for purchase of services, like a 28E agreement. Auditor Sands was highly supportive of a single document that could be adopted by all counties in our service area.

We have worked with one of our county attorneys to draft a 28E agreement that can be used by all 18 counties. I have attached this along with a request that at your next county supervisor meeting you might take action to adopt/execute the same. By its nature, it is designed to address all programming services provided by NEI3A so that as our roster of programs grows in the post-pandemic times or perhaps you find interest in a different program, from the one you assist us with today, we have a single document that will continue to apply while maintaining compliance with use of public fund policy. This same information will be emailed if you choose to respond electronically.

Funding action that is directed to NEI3A is very important to our funding models, as it allows us to leverage this funding as matching funds for larger grant opportunities that support our services in those counties. NEI3A has a service area of 18 counties, which means our agency would have to manage 18 different 28E agreements for grant funding so we are hopeful you will support us in removing this administrative burden while ensuring your counties compliance with such funding.

Even if your county has already created a 28E agreement, contract or even if your county has not historically funded NEI3A, we would ask your support in adopting this single document with the hope we can continue to efficiently expand services and develop partnerships with all 18 of our counties.

If there are any questions about our agency or the attached 28E agreement, I will do my best to get you the answers you need. Your feedback is critical and welcome at your earliest convenience. I can be reached at 563-419-9766. If there are no questions, please execute the signature page and return to me at our Waterloo office.

Thank you for your support of NEI3A and look forward to hearing from you soon.

Regards,

Minul JAC

Michael J. Donohue CEO Northeast Iowa Area Agency on Aging

Cc: Hardin County Auditor

607 Washington St., Decorah IA 52101 • 2728 Asbury Rd., Dubuque IA 52001 123 W. Main St., Marshalltown, IA 50158 • 3840 W. 9th St. Waterloo, IA 50702 www.nei3a.org • Toll-Free 1.800.779.8707

28E AGREEMENT FOR FUNDING FOR SERVICES BETWEEN NORTHEAST IOWA AREA AGENCY ON AGING AND ALLAMAKEE COUNTY, IOWA, BLACK HAWK COUNTY, IOWA, BREMER COUNTY, IOWA, BUCHANAN COUNTY, IOWA, BUTLER COUNTY, IOWA, CHICKASAW COUNTY, IOWA, CLAYTON COUNTY, IOWA, DELAWARE COUNTY, IOWA, DUBUQUE COUNTY, IOWA, FAYETTE COUNTY, IOWA, GRUNDY COUNTY, IOWA, HARDIN COUNTY, IOWA, HOWARD COUNTY, IOWA, JACKSON COUNTY, IOWA, MARSHALL COUNTY, IOWA, POWESHIEK COUNTY, IOWA, TAMA COUNTY, IOWA, AND WINNESHIEK COUNTY, IOWA.

THIS AGREEMENT (hereinafter " Agreement ") is made and entered into pursuant to Iowa Code Chapter 28E, to be effective on the date herein provided, by and between Allamakee County, Iowa, Black Hawk County, Iowa, Bremer County, Iowa, Buchanan County, Iowa, Butler County, Iowa, Chickasaw County, Iowa, Clayton County, Iowa, Delaware County, Iowa, Dubuque County, Iowa, Fayette County, Iowa, Grundy County, Iowa, Hardin County, Iowa, Howard County, Iowa, Jackson County, Iowa, Marshall County, Iowa, Poweshiek County, Iowa, Tama County, Iowa, Winneshiek County, Iowa, all organized and existing under the laws of the State of Iowa (hereinafter collectively referred to as "Counties" and individually as "County") and Northeast Iowa Area Agency on Aging, an Iowa non-profit corporation (hereinafter "Agency") (collectively referred to herein as the "Parties"). This Agreement shall not create a separate entity.

WHEREAS the Agency is a private agency as defined in Iowa Code Section 28E.2, and is a nonprofit corporation duly formed and existing pursuant to the laws of the State of Iowa; and

WHEREAS the County is a political subdivision duly formed and existing pursuant to the laws of the State of Iowa and is a public agency as defined in Iowa Code Chapter 28E; and

WHEREAS lowa Code Chapter 28E authorizes public agencies to enter into agreements for joint or cooperative action with public or private entities; and

WHEREAS Agency is designated an instrumentality of the State of Iowa by the Iowa Department of Aging; and,

WHEREAS there is a long-term shift in the aging demographics of our state requiring increased need for community supports and services to assist this population; and,

WHEREAS Agency and the County have determined it to be in the best interest of the respective Parties to enter a 28E Agreement to coordinate efforts to improve the lives of older lowans in each County by transforming services to better serve older lowans, support their caregivers, and collaborate with community partners; and,

WHEREAS the Parties believe it is in their best interest to enter into a written agreement setting forth their respective rights and obligations.

NOW THEREFORE, in consideration of the mutual promises and agreements contained herein, and upon the following terms and conditions, Agency and the County agree as follows:

- 1. <u>Purpose</u>. Pursuant to the provisions of Chapter 28E of the Code of Iowa, the purpose of this Agreement shall be to provide for the joint exercise of the respective powers of the parties hereto in connection with achieving the goals of assisting older persons to remain in their homes independently, and to support their caregivers.
- <u>Administration</u>. No separate legal or administrative entity or joint board will be established by this Agreement. The Winneshiek County Auditor and the CEO of the Agency will be designated as the administrators of the Agreement for the purpose of Iowa Code Section 28E.6. No joint budget will be established or maintained for the purpose of carrying out the terms of this Agreement.
- 3. <u>Duration</u>. This Agreement shall be for a one-year term with an effective commencement date of July 1, 2021 and shall automatically renew for a one (1) year period under the same terms and conditions unless otherwise terminated as forth below in Paragraph 7.
- 4. <u>Goals Of Funding.</u> The goal of this joint action between the County and Agency shall be to serve older lowans and their caregivers in County through programs and services including option counseling, case management, meal programs, caregiver support, respite services, evidence base health programs, advocacy, and recreation and education programs.
- 5. <u>Funding</u>. The Agency shall, in consideration of receiving an annual payment from County in an amount determined annually by County, provides direct services in the form of programs identified in paragraph 4, above, that impact the health and welfare of County residents. Funding provided by County will be used for:
 - A portion of Family Services Outreach staffing, administrative and indirect costs in County.
 - Local match requirements for Agency programs serving residents of County.
 - Support for additional funding needs of Agency programs serving residents of County.

Expenditures will be tracked and be reported to County at its request. Agency will reimburse County for any funds paid to Agency that the Agency cannot document as having been used for the purposes described in this Agreement. Agency shall be audited annually by an independent auditor to include review of public purpose requirements.

- 6. <u>Supervision.</u> It is agreed that the policies and activities of the Agency shall be determined and overseen by the Board of Directors of the Agency.
- 7. <u>Termination.</u> This Agreement shall automatically renew for one (I) year periods, commencing from its effective date under the same terms and conditions unless the terms are modified in writing by the joint action of the Parties or by written notice of termination provided by one party to the other no less than thirty (30) days prior to the expiration of any one (1) year term. This Agreement may also be terminated by any Party upon the breach of any provision s of this Agreement by another Party. This Agreement shall remain in full force and effect to the end of the specified term or until terminated or cancelled pursuant to this Agreement.
- 8. <u>Compliance.</u> Each party agrees that it will comply with all Federal, State and Local laws and regulations applicable to its performance under this Agreement.

- 9. <u>Status of the parties.</u> It is expressly understood and agreed by the parties that nothing contained in this Agreement will be construed to create a partnership, association or other affiliation or like relationship between the parties, it being specifically agreed that the relation is and will remain that of independent parties to a cooperative contractual relationship. In no event will either party be liable for the debts or obligations of the other party.
- 10. <u>Notices.</u> All notices and other communications to be given under this Agreement will be deemed given when either personally delivered or mailed by first class mail, postage prepaid, with proper address to the following addresses until otherwise notified:

<u>To the Agency:</u> Northeast Iowa Area Agency on Aging Attn: CEO 3840 W 9th St. Waterloo, IA 50702

<u>To the County:</u> At the address on the signature page approving this Agreement.

- 11. <u>Construction</u>. This Agreement shall be construed so as to comply with the requirements of the laws of the State of Iowa. The provisions of this Agreement and all paragraphs and sections under it are to be construed with a view to affect its objects and to promote the intent of the parties who have fixed their signatures herein.
- 12. <u>Forum/Law.</u> The Parties consent to the jurisdiction of the Iowa District Court in and for the County wherein a dispute arose for all matters relating to this Agreement and agree that this Agreement will be governed by the laws of the State of Iowa.
- 13. <u>Severability</u>. If any provision of this Agreement is held illegal or invalid, the illegality or invalidity of such provision will not affect any of the remaining provisions and this Agreement will be construed and enforced as if such illegal or invalid provision had not been contained herein.
- 14. <u>Waiver</u>. The failure of either of the parties to enforce any right or provision under this Agreement will not constitute a waiver of such right or provision unless acknowledged and agreed to by such party in writing. In addition, no waiver of a party's right or remedy will affect the other provisions of this Agreement.
- 15. <u>Force Majeure.</u> Notwithstanding anything contained in this Agreement to the contrary, no party will be liable to the other for failure to comply with any obligation under this Agreement if such party is prevented from doing so by reason of events beyond the reasonable control of the party.
- 16. <u>Assignment.</u> No party may assign any right or obligation under this Agreement, in whole or in part, without the other party's prior written consent. This Agreement will be binding upon and will inure to the benefit of the parties and their respective successors and permitted assignees.

- 17. No Third-Party Beneficiaries. This Agreement is entered into by and between the Parties hereto for their benefit. There is no intent by any Party to create, imply, or establish a third-party beneficiary or status or rights in any person except as expressly set forth in this Agreement, and no such third party will have any right to enforce any benefit created or established under this Agreement.
- 18. Method Of Approval. The parties hereto shall approve this Agreement by resolution, which respective resolutions shall authorize the representative of the Agency Board of Directors and the respective County Board of Supervisors to execute this Agreement.
- 19. Counterparts. This Amendment may be executed in nineteen (19) counterparts, each of which so executed shall be deemed to be an original.
- 20. Effect of any County Not Approving Agreement. Should any County choose not to approve this Agreement, that County's decision will not impact the enforceability of the terms of this Agreement as between the Agency and those Counties that do approve the Agreement.
- 21. Entire Agreement. This Agreement supersedes all previous agreements, amendments, arrangements, and understandings between the parties with respect to the subject matter hereof and constitutes the entire agreement between the parties.
- 22. Amendments. This Agreement may be amended by a written instrument approved and executed by the Agency and the County and filed with the Iowa Secretary of State in accordance with Iowa Code Section 28E.8.
- 23. Agreement Filing. When this Agreement has been approved by the Parties hereto, it shall be filed with the Secretary of State of the State of Iowa in accordance with the provisions of the Iowa Code Section 28E.8.
- 24. Agreement Effective Date. This Agreement shall be effective from, on and after the date which this Agreement is recorded and filed as herein provided.

IN WITNESS WHEREOF, this Agreement has been approved by appropriate action and duly executed by the parties on the dates written below.

DATED by Agency this 27 day of August , 2021.

NORTHEAST IOWA AREA AGENCY ON AGING

Michael J. Jonohue, CEO

Kel hall

MEI3A Board of Directors, Secretary

DATED by County this _____ day of _____, 2021.

HARDIN COUNTY BOARD OF SUPERVISORS

BJ Hoffman Chairperson 1215 Edgington Avenue Eldora, IA 50627

Attest:

Jolene Pieters County Auditor

PROCLAMATION National Voter Registration Month

WHEREAS, registering to vote empowers eligible citizens to exercise their right to vote on Election Day; and

WHEREAS, Iowa consistently ranks among the top 10 states in the nation for voter registration and voter participation, with more than two-million residents currently registered to vote; and

WHEREAS, 17-year-olds are now eligible to register to vote in Iowa; and

WHEREAS, Iowa's voter registration process is easier and more convenient than ever before, with online voter registration, Election Day registration, and applications available through government agencies across the state; and

WHEREAS, the State of Iowa's online voter registration system enables citizens to register to vote and update their registration status quickly and easily, any time of day; and

WHEREAS, we encourage all interested citizens and all appropriate media outlets and civic organizations to participate in this non-partisan voter registration awareness campaign to encourage the maximum participation of qualified voters in Iowa.

NOW, THEREFORE, We, the Hardin County Board of Supervisors, do hereby proclaim September 2021 as National Voter Registration Month and Tuesday, September 28th, 2021, as National Voter Registration Day.

Dated this _____ day of _____, 2021

BJ Hoffman, Chair Hardin County Board of Supervisors

ATTEST:

Jolene Pieters, Hardin County Auditor



HARDIN COUNTY

Auditor's Office

Order # 5929

Date: 9/3/2021

To the Treasurer of Hardin County Iowa:

	uthorized to:	Abate/S		e20	20	taxes of:		
Hoyt, David L & R	enee L			_	690	Eldora City		
Owner's Name					Tax Distri			
87-19-07-152-019 Parcel Number	<u>,</u>	Lot 15 & E 1/2 Property Descripti		Creek E	states, El	dora		
							1	-
Credits	Military Values	Homestead Credit	Ag Land Credit		/ Farm edit	Elderly Credit		BPTC Credit
Gross Value	-	4,850.00			-			
% Funded								
Net		220.00			- 12			
			VALUES			56.4094%	<u> </u>	
Did Bidg Value	-	New 100% Bld	VALUES g Value \$	-	New Ta		- \$	-
Old Bldg Value Old Land Value		_New 100% Bld	g Value _\$	- 25,850	_	56.4094% xable Bldg xable Land	\$	- 14,582
Old Land Value Old Dwelling	· · · · · · · · · · · · · · · · · · ·		g Value _\$ d Value _\$	25,850 	_ New Ta	xable Bldg	\$	- 14,582 -
Old Land Value Old Dwelling Military Credit	\$ 210,950	New 100% Lan New 100% Dw	g Value \$ d Value \$ elling \$	-	_ New Ta _ New Ta _	xable Bldg xable Land xable Dwell	\$ \$ \$	-
Old Land Value Old Dwelling Military Credit	\$ 210,950	New 100% Lan	g Value \$ d Value \$ elling \$	-	_ New Ta _ New Ta _	xable Bldg xable Land	\$ \$ \$ \$ \$ \$	-
Old Land Value Old Dwelling Military Credit	\$ 210,950	New 100% Lan New 100% Dw	g Value \$ d Value \$ elling \$	25,850	_ New Ta _ New Ta _	xable Bldg xable Land xable Dwell	\$ \$ \$ \$	-
Old Land Value	\$ 210,950	New 100% Lan New 100% Dw	g Value \$ d Value \$ elling \$ ue \$	25,850	_ New Ta _ New Ta _	xable Bldg xable Land xable Dwell	\$ \$ \$ \$	- 14,582 - - 14,582
Old Land Value Old Dwelling Military Credit Total Old Value	\$ 210,950 \$ 236,800	New 100% Lan New 100% Dw Total New Valu	g Value \$ d Value \$ elling \$ ue \$	25,850	_ New Ta _ New Ta _ _ Total No	xable Bldg xable Land xable Dwell	\$ \$ \$ \$	-

 Amount Due
 \$ 440.00
 Tax Receipt # 254718

 Net change
 \$ 5,380.00

Jolene Pieters, Auditor

SEP 01 2021 Seal Estate Parcel: 871907152019 🛃 Save and Close 🚔 Brint Screen 🕢 🕢 Help 🦷 🕨 🛱 🚺 🗖 🖸 Documents (1) 🔹 HARDIN COUNTY AUDITOR District: 69000 - ELDORA CITY Parcel: 871907152019 Class: <u>R-Residential</u> Legal: LOT 14-15 OTTER CREEK ESTA... Owner: Hoyt David Lynn Hoyt Ren., Alerts (0) Year: 2021 Assessor Situs: 2468 DOLE DR Overview 2021 Full Value Exempt Value Assessed Value Prior Full (2020) Prior Assessed General Land Value 25,457 23,500 Ownership Building Value 0 Situs Address **Dwelling Value** 210,950 Legal Total Value Values 234,450 210,950 236,800 Tax Breakdown Net Arres 0.600 (1) Credits Adjusted CSR 0.00 (1) Transfers Unadjusted CSR 0.00 (2) Lineage # of Units 0.0000 (0) Notes # of Buildings 0 (0) Certificates # of Dweltings 1 (0) Advanced Payments CSR Per Acre Exemptions (1) Reconciliation Charges ▼ 0, Auditor Parcel Value Type - Change Class TIF District Treasurer Parcel Property Class Beacon Map Sub Class · 0, Frozen Base Beacon Tax District Change District View Snapshots 61 Documents Add Deactivate Property Class District Active ∇ Current Δ Exempt Assessed Pnor Assessed 69000 \sim 234,450 210,950 23,500 236,800

FIL FD

This parcel should have had an Urban Revite tax exemption applied for 1/1/2020, exempting the value of \$210,950 for the dwelling, taxes payable 2021/2022. (applies to the dwelling only – taxes on land still due). However, this 5-year graduated exemption was missed and not applied until 1/1/2021, when this omission was caught.

I talked to the taxpayer and assured him that he would get the full benefit of the abatement, however, he didn't want to pay taxes on the dwelling this year and has requested we correct this and apply the exemption for 1/1/2020.

I am requesting an abatement of taxes, applying the 5-year graduated exemption for 1/1/2020.

connig Arisch 8731/2021



HARDIN COUNTY AUDITOR

COUNTY RECORDER'S REPORT OF FEES COLLECTED (See Chapter 342, Code)

State of IOWA)SS:County of)HARDIN COUNTY

TO: The Board of Supervisors of HARDIN COUNTY

I, LORI S. KADNER, Recorder of the above-named County and State, do hereby certify that the following is a true and correct statement of the fees collected by me in my office for the period of <u>August 1, 2021</u> through <u>August 31, 2021</u> and the same has been paid to the County Treasurer.

All of which is respectfully submitted.

RECORDER LORI S. COUNT

<u>9/2/2021</u> DATED

JOLENE PIETERS

COUNTY AUDITOR

CHAIRMAN

BOARD OF SUPERVISORS

Recorder's Monthly Report to the Treasurer

08/02/2021 to 08/31/2021

Account Number	Description	Net
0001-1-07-8000-400000-2	Use Tax-DOR	(\$6,127.50)
0001-1-07-8000-400000-3	State Sales Tax-DOR	(\$4,668.60)
0001-1-07-8000-400000-4	Local Option Tax-DOR	(\$658.10)
0001-1-07-8000-401000-1	Snowmobile Registration Fees-State	(\$16.50)
0001-1-07-8000-401001	Snowmobile Titles - State	(\$6.50)
0001-1-07-8000-402000	RVVRS Boat Registration Fees - State	(\$349.65)
0001-1-07-8000-402001-1	RVVRS Boat Titles - State	(\$24.00)
0001-1-07-8000-402001-2	RVVRS Boat Titles - DOR	(\$80.00)
0001-1-07-8000-402002-1	RVVRS Boat Liens - State	(\$6.00)
0001-1-07-8000-402002-2	RVVRS Boat Liens - DOR	(\$20.00)
0001-1-07-8000-403000-1	Hunting & Fishing Fees-State	(\$409.00)
0001-1-07-8000-404000-2	Real Estate Transfer Tax-State	(\$7,484.62)
0001-1-07-8000-406000-1	Vitals Certified Copies-State	(\$1,232.00)
0001-1-07-8000-407000-1	ATV Registration Fees-State	(\$186.50)
0001-1-07-8000-407000-2	ATV Titles-State	(\$65.00)
0001-1-07-8000-407000-3	ATV Liens-State	(\$6.50)
0001-1-07-8000-413001-1	Marriage License-State	(\$310.00)
Total		(\$21,650.47)

Revenue

Account Number	Description	Net
0001-1-07-8000-400000	Recording of Instruments	(\$7,565.00)
0001-1-07-8000-400000-1	Over Payment	(\$17.00)
0001-1-07-8000-401000	Snowmobile Writing Fees (\$5.00)-County	(\$5.00)
0001-1-07-8000-402001	RVVRS Boat Titles - County	(\$80.00)
0001-1-07-8000-402002	RVVRS Boat Liens - County	(\$20.00)
0001-1-07-8000-403000	Hunting & Fishing Fees-County	(\$13.50)
0001-1-07-8000-404000	Real Estate Transfer Tax-County	(\$1,560.18)
0001-1-07-8000-406000	Vitals Certified Copies-County	(\$448.00)
0001-1-07-8000-407000	ATV Writing Fees(\$5.00)-County	(\$55.00)
0001-1-07-8000-408000	RVVRS Writing Fees - County	(\$92.50)
0001-1-07-8000-410000	Auditor's Transfer Fees - \$5.00	(\$725.00)
0001-1-07-8000-413001	Marriage License-County	(\$40.00)
0001-1-07-8000-550000	Photocopy/Fax Fees	(\$215.25)
0024-1-07-0000-414000	Document Management Fees	(\$335.00)
5410-1-07-0000-416000	Electronic Transaction Fees	(\$335.00)
Total		(\$11,506.43)
2141 CT 114 (1971) - 1984 CT 11		

Grand Total

(\$33,156.90)

Recorder's Monthly Report to the Treasurer

08/02/2021 to 08/31/2021

Range Summary		
Range	Account	Net
Department of Revenue	0004 4 07 2000 400000 4 Local Option Tay DOD	(\$250.40)
	0001-1-07-8000-400000-4 Local Option Tax-DOR 0001-1-07-8000-400000-3 State Sales Tax-DOR	(\$658.10) (\$4,668.60)
	0001-1-07-8000-400000-2 Use Tax-DOR	(\$4,008.00)
	0001-1-07-8000-402002-2 CSe Tax-DOK	(\$20.00)
	0001-1-07-8000-402001-2 RVVRS Boat Titles - DOR	(\$80.00)
	0001-1-07-8000-404000-2 Real Estate Transfer Tax- State	(\$7,484.62)
Department of Revenue		(\$19,038.82)
Hunting and Fishing	0001-1-07-8000-403000 Hunting & Fishing Fees- County	(\$13.50)
	0001-1-07-8000-403000-1 Hunting & Fishing Fees- State	(\$409.00)
Hunting and Fishing		(\$422.50)
Marriage Application		
	0001-1-07-8000-413001-1 Marriage License-State	(\$310.00)
	0001-1-07-8000-413001 Marriage License-County	(\$40.00)
Marriage Application		(\$350.00)
RVVRS County		
	0001-1-07-8000-408000 RVVRS Writing Fees - County	(\$92.50)
	0001-1-07-8000-401000 Snowmobile Writing Fees (\$5.00)-County	(\$5.00)
	0001-1-07-8000-402001 RVVRS Boat Titles - County	(\$80.00)
	0001-1-07-8000-407000 ATV Writing Fees(\$5.00)- County	(\$55.00)
	0001-1-07-8000-402002 RVVRS Boat Liens - County	(\$20.00)
RVVRS County		(\$252.50)
RVVRS State		(00 50)
	0001-1-07-8000-401001 Snowmobile Titles - State	(\$6.50)
	0001-1-07-8000-402002-1 RVVRS Boat Liens - State 0001-1-07-8000-402000 RVVRS Boat Registration	(\$6.00)
	Fees - State	(\$349.65)
	0001-1-07-8000-402001-1 RVVRS Boat Titles - State	(\$24.00)
	0001-1-07-8000-407000-2 ATV Titles-State	(\$65.00)
	0001-1-07-8000-407000-1 ATV Registration Fees- State	(\$186.50)
	0001-1-07-8000-401000-1 Snowmobile Registration Fees-State	(\$16.50)
	0001-1-07-8000-407000-3 ATV Liens-State	(\$6.50)
RVVRS State		(\$660.65)
Transfer Tax		
	0001-1-07-8000-404000 Real Estate Transfer Tax- County	(\$1,560.18)
3	0001-1-07-8000-404000-2 Real Estate Transfer Tax- State	(\$7,484.62)
Transfer Tax		(\$9,044.80)
Vitals Certified Copies		
	0001-1-07-8000-406000-1 Vitals Certified Copies- State	(\$1,232.00)
	0001-1-07-8000-406000 Vitals Certified Copies- County	(\$448.00)

Recorder's Monthly Report to the Treasurer

08/02/2021 to 08/31/2021

Vitals Certified Copies

(\$1,680.00)

HARDIN CO. SHERIFF'S OFFICE

David L. McDaniel 116 14th Avenue 1ldora, Iowa 50627 41-939-8189 -800-568-4373 'ax 641-939-8249

A New Century of Service

21-22 Fiscal Year	August fees	
0001-1-05-1000-440003	Civil Fees	\$ 1,952.62
0001-1-05-1000-440004	Civil Mileage	\$ 307.73
0001-4-05-9100-847000	Prescriptions/MH	
		\$ 2,260.35
21-22 Fiscal Year	August fees	
0001-1-05-1000-250100	Contract Law	\$ 19,263.65
0001-1-05-1000-250200	Care Prisoners/Accomodatio	\$ 35,951.94
0001-1-05-9000-440002	Driving Records	\$ 6.50
0001-1-05-1000-440006	Purchase Permits	\$ -
0001-1-05-1000-441000	Weapon Permits	\$ 420.00
0001-1-05-1000-443000	Work Release	\$ -
0001-1-05-1000-445000	Sex Offender Reg.	\$ 75.00
0001-1-05-1000-550001	Copy Reports	\$ 50.00
0001-1-05-1000-850100	CO ENF Surcharge	\$ -
0001-1-05-1000-440007	Fingerprint fees	\$ 70.00
0001-4-05-1000-49000	Miscellaneous	\$ -
	Total:	\$ 55,837.09
	Total fees	\$ 58,097.44
Funds paid to Treasurer	FY 21/22	

See 2nd page for total revenue

2020-2021 Civil fees August		
0001-1-05-1000-440003	Civil Fees	\$ 574.95
0001-1-05-1000-440004	Civil Mileage	\$ 352.05
0001-4-05-9100-847000	Prescription/MH	
	Total:	\$ 927.00
2020-2021 Misc fees August		
0001-1-05-1000-250100	Contract Law	\$ -
0001-1-05-1000-250200	Care Prisoners	\$ -
0001-1-05-9000-440002	Driving Records	\$ -
0001-1-05-1000-440006	Purchase Permits	\$ -
0001-1-05-1000-441000	Weapon Permits	\$ -
0001-1-05-1000-443000	Work Release	\$ -
0001-1-05-1000-445000	Sex Offender Reg.	\$ -
0001-1-05-1000-550001	Copy Reports	\$ -
0001-1-05-1000-850100	CO ENF Surcharge	\$ 37.50
0001-1-05-1000-589010	Restitution	\$ 352.26
0001-4-05-1000-259465	Social Security Reward	\$ -
0001-1-05-1000-550005	Fingerprint fees	\$ -
	Total:	\$ 389.76

Total fees	\$	1,316.76
31-Aug-21 Funds paid to Treasurer	FY 2	0/21

Total revenue for month -

\$59,414.20



HARDIN COUNTY Employee Change of Status Report

Please enter the followir	ng change(s) as of _	09/30/2021	_	
		Date		
Name: Bruce Haskin			Department:Secor	
Address: 1601 15th A	venue		Position: Truck Driv	/er
Eldora	IA	50627	Salary/Hourly Rate:	\$23.02/hour
City	State	Zip Code		
Fund: 20 - Secondar	y Roads		_	
Status: X Full-time	Permane	nt Part-time	Temporary/Seasonal Par	t-time
Reason of Change:				
Hired	Resignation			
Promotion	X Retirement			
Demotion	🗌 Layoff			
Pay Increase	Discharge			
Leave of Absence	Dates		_	
Othern				
Other:				
Dates of Employment: _	06/29/1987_to_	09/30/2021 To	Last Day of Work	09/30/2021
Beyond the last day of w	vork, the following	vacation time w	vas (or will be paid):	to
			From	n To
Authorized by:	Elected Official o	r Department Head		Date
	Elected Official 0			Date
Authorized by:	Board of S	Supervisors		Date



Please enter the followin	g change(s) as of	12/31/2021		
		Date	_	
Name: Kevin Wykle			Department:Secor	
Address: 607 Catherin	ne Street		Position: Truck Driv	ver
Radcliffe	IA	50230	Salary/Hourly Rate:	\$22.64/hour
City	State	Zip Code		
Fund: 20 - Secondary	/ Roads		_	
Status: X Full-time	Permane	nt Part-time	Temporary/Seasonal Par	t-time
Reason of Change:				
Hired	Resignation			
Promotion	X Retirement			
Demotion	Layoff			
Pay Increase	Discharge			
Leave of Absence			_	
o 1	Dates			
Other:				
Dates of Employment: _	03/29/1976to	12/31/2021 To	Last Day of Work	12/31/2021
			vas (or will be paid):	to
5	, 8		From	
Authorized by:				
	Elected Official o	r Department Head		Date
Authorized by:				
<u></u>	Board of S	Supervisors		Date



HARDIN COUNTY Courthouse

HARDIN COUNTY COURTHOUSE 1215 EDGINGTON AVE. ELDORA, IA 50627

Please enter the following	change(s) as of	9/8/2021		
		Date	_	
Name: Drake Baade			Department:She	riff
Address: 310 W Maple			Position: P/T Cor	
Hubbard	lowa	50122	Salary/Hourly Rate	
City	State	Zip Code	_ , ,	
Fund: 0001-05-1050-00	00-10108		_	
Status: 🗌 Full-time	X Permaner	nt Part-time	Temporary/Seasonal F	Part-time
Reason of Change:				
🗙 Hired	Resignation			
Promotion	Retirement			
Demotion	🗌 Layoff			
Pay Increase	Discharge			
Leave of Absence			_	
	Dates			
Other:				
Dates of Employment:	to _		Last Day of Work (if applicable)	
				to
Beyond the last day of wo	rk, the following	vacation time	was (or will be paid):F	rom To
	\frown			
Authorized by:Qm	ne a destr	ν Λ		9-1-2021
	Elected Official o	r Department Head	<u></u>	Date
Authorized by:	Board of S	Supervisors		Date



HARDIN COUNTY

Courthouse

Please enter the followin	g change(s) as of	09/08/2021		
	88-(-)	Date	_	
Name: Jennifer Kapp	el			
Address: 1016 Worth	Street		Position: F/T Jailer	
Ackley	lowa	50601	Salary/Hourly Rate: \$1	9.38
City	State	Zip Code	_ , , ,	
Fund:			_	
Status: X Full-time	Permane	ent Part-time	Temporary/Seasonal Part-ti	me
Reason of Change:				
Hired	🔀 Resignation			
Promotion	Retirement			
Demotion	Layoff			
Pay Increase	Discharge			
Leave of Absence			_	
	Dates			
Other:	······································			
Dates of Employment: _	8/1/2015 to	9/8/2021	Last Day of Work (if applicable)	8/25/2021
Beyond the last day of w	vork, the following	g vacation time	was (or will be paid): <u>8/27/202</u> From	$\frac{1}{10} to \frac{9/8/2021}{To}$
			From	10
	~ 0.110			9.1.2021
Authorized by:	Elected Official	or Department Head		Date
Υ.				
Authorized by:	Doord	Supervisors		Date
	Board of	Supervisors		Date



HARDIN COUNTY

Courthouse

HARDIN COUNTY COURTHOUSE 1215 EDGINGTON AVE. ELDORA, IA 50627

Please enter the following	change(s) as of	9/8/2021			
		Date	_		
Name: Ian N. Showers	6		Department:Sh	neriff	
Address: 210 S Jen	nings Lot #	8	Position: P/T C		ficer
Conrad	lowa	50621		ate: \$18.90	
City	State	Zip Code			
Fund: 0001-05-1050-0	00-10108				
Status: 🗌 Full-time	🔀 Permane	nt Part-time	Temporary/Seasona	l Part-time	
Reason of Change:					
🔀 Hired	Resignation				
Promotion	Retirement				
Demotion	🗌 Layoff				
Pay Increase	Discharge				
Leave of Absence			_		
	Dates				
Other:					
	<u>,</u>				
Dates of Employment:	to _		Last Day of Wo	ork	
Beyond the last day of wo	ork, the following	vacation time	was (or will be paid):	to	То
	-				
Authorized by:	NED NOR	161		9-1-	2021
Autionzed by.	Elected Official of	or Department Head		Dat	
, , , , , , , , , , , , , , , , , , ,					
Authorized by:	Board of	Supervisors		Dat	te

lowa Department of Natural Resources

Construction Permit Application Form

Confinement Feeding Operations

INSTRUCTIONS:

Prior to constructing, installing, modifying or expanding a confinement feeding operation structure¹, answer questions 1-8 on Item 3, Section A (page 2), to determine if a construction permit is required. To calculate the animal unit capacity (AUC) of the operation, complete Table 1 (page 4). If a construction permit is required, complete the rest of the form, have the applicant(s) sign it on pages 5 and 6. Mail to the DNR (see address on page 5) this application form, documents and fees requested in Checklist No. 1 or 2 (pages 10-15). See item 5 (page 5), to determine which checklist to use.

If a construction permit is not needed, some pre-construction requirements may still apply prior to the construction of a formed manure storage structure². See page 5 for additional DNR contact information.

THIS APPLICATION IS FOR:

- 1. X A new confinement feeding operation
- 2. An existing confinement feeding operation (answer all of the following questions):
 - a) Facility ID No. (5 digit number):
 - b) Date when the operation was first constructed: Separation distance table used:
 - c) Date when the last construction, expansion or modification was completed:

(Not needed if the confinement operation has previously received a construction permit from DNR.)

d) Is this also an ownership change? 🗌 Yes 🗌 No If yes box is checked additional fees apply. See page 8

ITEM 1 – LOCATION AND CONTACT INFORMATION (See page 17 for instructions and an example):

A)	Name of ope	eration: Schill	er Site				
	Location:	NE	SE	03	T89N R22W	Alden	Hardin
		(1/4 1/4)	(%)	(Section)	(Tier & Range)	(Name of Township)	(County)
B)	Applicant info	ormation:					
	Name: Kyle	e Janes			Title:		
	Address: 14	4987 120th St.,	Alden, IA 5000	06			
	Telephone:	515-669-1680	Fax:		Email:		
C)	Person to cor	ntact with quest	ions about thi	s application	(if different than appli	icant):	
	Name: Kent	t Krause			Title:		
	Address: 62	20 Country Club	Rd., Iowa Fall	s, IA 50126			
	Telephone:	641-648-7300	Fax:		Email:		

- Enclose aerial photo or engineering drawing showing the proposed location of the confinement feeding operation structure¹ and all applicable separation distances, as requested in Attachment 1 (pages 11-12 or 14-15). See example of aerial photo on pages 18 to 19, at the end of this form.
- I manage or have a 10% or more ownership interest in another confinement feeding operation located within 2,500 feet of the proposed site. Please contact the DNR AFO Program staff at (712) 262-4177 to verify site adjacency requirements.

 ¹ Confinement feeding operation structure = animal feeding operation structure (confinement building, manure storage structure or egg washwater storage structure) that is part of a confinement feeding operation. Manure storage structures include formed and unformed manure storage structures.
 ² Formed manure storage structure = covered or uncovered concrete or steel tanks, and concrete pits below the building.

ITEM 2 – SITING INFORMATION:

- A) Karst Determination: Go to DNR AFO Siting Atlas at http://programs.iowadnr.gov/maps/afo/. Search for your site by either scrolling into your location or entering an address or legal description in the bottom search bar. Left click on the location of your proposed structure. Make sure the karst layer box is checked on the map layers. If you cannot access the map, or if you have questions about this issue, contact the AFO Engineer at (712) 262-4177. Check one of the following:
 - X The site is not in karst or potential karst. Print and enclose the map with the name and location of the site clearly marked.
 - The site is in karst. The upgraded concrete standards of 567 IAC 65.15(14)"c" must be used. Refer to "Applicant's submittal checklist" on page 10 for karst documentation.
 - The site is within 1,000 feet of a known sinkhole, Secondary Containment Barrier is required in accordance with 567 IAC 65.15(17).

B) Alluvial Soils Determination: Go to the AFO Siting Atlas as described above. Make sure the alluvial layer box is checked on the map legend. If you cannot access the map, or if you have questions about this issue, contact DNR Flood Plain at (866) 849-0321. Check one of the following:

- The site is not in alluvial soils. Print and enclose the map with the name and location of the site clearly marked.
- The site is in alluvial soils. You will need to submit a request for a flood plain determination from DNR Flood Plain (866) 849-0321. After receiving determination submit one of the following:
- Not in 100-year floodplain or does not require a flood plain permit. Include correspondence from the DNR Flood Plain Section.
- Requires flood plain permit. Include flood plain permit.
- Documentation has been submitted to determine site is not in alluvial soils. Refer to "Applicant's Submittal Checklist" on page 10 for alluvial soils documentation.

ITEM 3 – OPERATION INFORMATION:

- A) A construction permit is required prior to any of the following:
 - 1. Constructing or modifying any unformed manure storage structure³, constructing or modifying a confinement building that uses an unformed manure storage structure³, or increasing animal units in a confinement building that uses an unformed manure storage structure.
 - 2. 🔀 Constructing, installing or modifying a confinement building or a formed manure storage structure² at a confinement feeding operation if, after construction, installation or expansion, the AUC of the operation is 1,000 animal units (AU) or more. This also applies to confinement feeding operations that store manure exclusively in a dry form.
 - Initiating a change that would result in an increase in the volume of manure or a modification in the manner in which 3. manure is stored in any unformed manure storage structure³, even if no construction or physical alteration is necessary. Increases in the volume of manure due to an increase in animal capacity, animal weight capacity or AUC up to the limits specified in a previously issued construction permit do not require a new construction permit.
 - 4. Initiating a change, even if no construction or physical alteration is necessary, that would result in an increase in the volume of manure or a modification in the manner in which manure is stored in a formed manure storage structure² if, after the change, the AUC of the operation is 1,000 AU or more. Increases in the volume of manure due to an increase in animal capacity, animal weight capacity or AUC up to the limits specified in a previously issued construction permit do not require a new construction permit.
 - 5. Constructing or modifying any egg washwater storage structure or a confinement building at a confinement feeding operation that includes an egg washwater storage structure.
 - 6. Initiating a change that would result in an increase in the volume of egg washwater or a modification in the manner in which egg washwater is stored, even if no construction or physical alteration is necessary. Increases in the volume of egg washwater due to an increase in animal capacity, animal weight capacity or AUC up to the limits specified in a previously issued construction permit do not require a new construction permit.
 - 7. Repopulating a confinement feeding operation if it was closed for 24 months or more and if any of the following apply:
 - 1. The confinement feeding operation uses an unformed manure storage structure³ or egg washwater storage structure;
 - 2. I The confinement feeding operation includes only confinement buildings and formed manure storage structures² and has an AUC of 1,000 AU or more.
 - 8. 🔲 Installing a permanent manure transfer piping system, unless the department determines that a construction permit is not required.

³ Unformed manure storage structure = covered or uncovered anaerobic lagoon, earthen manure storage basin, aerobic earthen structure. 03/2021 cmc 2

B) In your own words, describe in detail, the proposed construction, expansion, installation, modification or repair being proposed in this project. (Must be completed) Attach additional pages if necessary:

I will be constructing a 2 barn site that will house 5400 head of finishing swine.

1. X A new confinement feeding operation proposed in a county that has adopted a CER.

Evaluation Resolution' (CER). Select the one that best describes your confinement feeding operation:

- 2. An existing operation constructed on or after April 1, 2002, in a county that has adopted a CER.
- 3. An existing operation constructed prior to April 1, 2002, with a current or proposed AUC of <u>1,667 AU or more</u>, in a county that has adopted a CER.
- 4. None of the above. Therefore, the master matrix evaluation is not required.
- D) Qualified Operation (must check one). If any of boxes 1 to 4 are checked, the operation is also a 'qualified operation'. A qualified operation is required to use a manure storage structure that employs bacterial action which is maintained by the utilization of air or oxygen, and which shall include aeration equipment. However, this requirement does not apply if box 5 is checked. Select the one that best describes your confinement feeding operation:
 - 1. A swine farrowing and gestating operation with an AUC of 2,500 AU or more. If the replacement breeding swine are raised and used at the operation, the animal units for those replacement animals do not count in the operations total AUC for the purpose of determining a qualified operation.
 - 2. A swine farrow-to-finish operation with an AUC of 5,400 AU or more.
 - 3. A cattle confinement feeding operation (including dairies) with an AUC of 8,500 AU or more.
 - 4. Other confinement feeding operations with an AUC of 5,333 AU or more.
 - 5. X This is not a qualified operation because:
 - a. 🔀 It is below the limits shown on boxes 1 to 4.
 - b. 🔲 It includes a confinement feeding operation structure¹ constructed prior to May 31, 1995.
 - c. [] It handles manure exclusively in a dry form (poultry).

ITEM 4 – ANIMAL UNIT CAPACITY (AUC) and, if applicable, ANIMAL WEIGHT CAPACITY (AWC):

A) Calculating AUC – Required for all operations

For each animal species, multiply the maximum number of animals that you would ever confine at one time by the appropriate factor, then add all AU together on Table 1 (page 4). Use the maximum market weight for the appropriate animal species to select the AU factor.

You must complete all applicable columns in Table 1. Use column a) to calculate the existing AUC, before permit for existing operations only. Use column b) to calculate the 'Total proposed AUC' (after a permit is issued) including new operations. The number obtained in column b) is the AUC of the operation and must be used to determine permit requirements. Use column c) to calculate the 'New AU' to be added to an existing operation. To calculate the indemnity fee (see page 7), also use column c), however, if the "Existing AUC" (column a) is 500 AU or less, enter the "Total proposed AUC" (column b) in the "New AU" (column c).

In calculating the AUC of a confinement feeding operation, you must include the AUC of all confinement buildings which are part of the confinement feeding operation, unless a confinement building has been abandoned. A confinement feeding operation structure¹ is abandoned if the confinement feeding operation structure¹ has been razed, removed from the site of a confinement feeding operation, filled in with earth, or converted to uses other than a confinement feeding operation structure¹ so that it cannot be used as a confinement feeding operation structure¹ without significant reconstruction. Therefore, in Table 1, enter the animal unit capacity of all the confinement buildings, including those that are from an "adjacent" operation located within 2,500 feet. For more information, contact the AFO Program at (712) 262-4177.

Animal Species	a) (Bi	Existing AUC efore permit)		b (A) Total AUC (fter permit)		
	(No. Head)	x (Factor)	= AUC	(No. Head)	x (Factor)	= AUC	1
Slaughter or feeder cattle		1.0			1.0		
Immature dairy cattle		1.0			1.0		
Mature dairy cattle		1.4			1.4		
Gestating sows		0.4			0.4		
Farrowing sows & litter		0.4			0.4]
Boars		0.4			0.4		Note: If the "Existing AUC"
Gilts		0.4			0.4		(column a) is 500 AU or less,
Finished (Market) hogs	0	0.4	0	5400	0.4	2160	enter the "Total proposed AUC" (column b) in the "New
Nursery pigs 15 lbs to 55 lbs		0.1			0.1		AU" (column c)
Sheep and lambs		0.1			0.1		
Goats		0.1			0.1		
Horses		2.0			2.0		1
Turkeys 7 lbs or more		0.018			0.018		1
Turkeys less than 7 lbs		0.0085	3		0.0085		1
Broiler/Layer chickens 3 lbs or more		0.01			0.01]
Broiler/Layer chickens less than 3 lbs		0.0025			0.0025]
Ducks		0.04			0.04		1
Fish 25 grams or more		0.001			0.001		1
Fish less than 25 grams		0.00006			0.00006		c) New AU = b) - a):
TOTALS:	a) E	xisting AUC:	0	b) Total pro	oposed AUC:	2160	2160
				(This is the	AUC of the ope	ration)	-

B) Calculating AWC - Only for operations first constructed prior to March 1, 2003

The AWC is needed for an operation that was first constructed prior to March 1, 2003, to determine some of the minimum separation distance requirements for construction or expansion.

The AWC is the product of multiplying the maximum number of animals that you would ever confine at any one time by their average weight (lbs) during the production cycle. Then add the AWC if more than one animal species is present (examples on how to determine the AWC are provided in 567 IAC 65.1(455B).)

If the operation was first constructed prior to March 1, 2003, you must complete all applicable columns in Table 2:

After permit)	
avg weight = AV	NC
0	
	c) New AWC = b) - a):
- F	posed AWC:

ITEM 5 - SUBMITTAL REQUIREMENTS Checklists No. 1 or 2 (pages 10-15) describe the submittal requirements, which are based on the type of confinement feeding operation structure¹ and AUC proposed. To determine which checklist to use, choose the option that best describes your confinement feeding operation:

- A) X Formed manure storage structures²: The proposed confinement feeding operation structure¹ will be or will use a formed manure storage structure². Check one of the following boxes:
 - 1. A swine farrowing and gestating operation with an AUC of 1,250 AU or more. Use Submittal Checklist No. 2 (page 13).
 - 2. Ľ A swine farrow-to-finish operation with an AUC of 2,750 AU or more. Use Submittal Checklist No. 2 (page 13).
 - 3. A cattle confinement feeding operation (including dairies) with an AUC of 4,000 AU or more. Use Submittal Checklist No. 2 (page 13).
 - 4. 🗍 Other confinement feeding operations with an AUC of 3,000 AU or more. Use Submittal Checklist No. 2 (page 13).
 - 5. 🔀 None of the above. Use Submittal Checklist No. 1 (page 10).

If any of boxes 1 to 4 are checked, the operation meets the threshold requirements for an engineer⁴ and a Professional Engineer (PE). licensed in Iowa, is required. For these cases, use Submittal Checklist No. 2 (page 13).

If you checked box 5, your operation is below threshold requirements for an engineer⁴ and a Professional Engineer (PE) is not required. Use Submittal Checklist No. 1 (page 10).

B) Dufformed manure storage structure³: The proposed confinement feeding operation structure¹, will be or will use an unformed manure storage structure³ or an egg washwater storage structure. A Professional Engineer (PE) licensed in Iowa must design and sign the engineering documents for any size of operation. Use Submittal Checklist No. 2 (page 13) and Addendum "A" (page 16).

ITEM 6- UTILIZING RURAL WATER SYSTEM FOR WATER SUPPLY

The proposed facility will utilize rural water and the providing rural water system has been notified and is aware of the proposed increase in water use.

ITEM 7 – SIGNATURE:

I hereby certify that the information contained in this application is complete and accurate.

Signature of Applicant(s):	Kye Ja	Date:	0/12/21	

MAILING INSTRUCTIONS:

To expedite the application process, follow the submittal requirements explained in Checklist No. 1 or 2 (pages 10 to 16), whichever applies. Page 1 of this form should be the first page of the package. Mail all documents and fees to:

Iowa DNR AFO Program 1900 N Grand Ave Gateway North, Ste E17 Spencer, IA 51301 (Note: Incomplete applications will be returned to the sender.)

Questions

Questions about construction permit requirements or regarding this form should be directed to an engineer of the animal feeding operations (AFO) Program at (712) 262-4177. To contact the appropriate DNR Field Office, go to http://www.iowadnr.gov/fieldoffice.

⁴ Threshold requirements for an engineer apply to the construction of a formed manure storage structure². Operations that meet or exceed the threshold requirements for an engineer are required to submit engineering documents signed by a professional engineer licensed in the state of Iowa. Please refer to Checklist No. 2 (pages 13-15). 03/2021 cmc 5

ITEM 8

Interested Parties Form Confinement Feeding Operation

Interest means ownership of a confinement feeding operation as a sole proprietor or a 10 percent or more ownership interest held by a person in a confinement feeding operation as a joint tenant, tenant in common, shareholder, partner, member, beneficiary or other equity interest holder. Ownership interest is an interest when it is held either directly or indirectly through a spouse or dependent child, or both.

INSTRUCTIONS:

Please list all persons (including corporations, partnerships, etc.) who have an interest in any part of the confinement feeding operation covered by this permit application.

Full Name	Address	City/State	Zip
Kyle Janes	14987 120th St.	Alden, IA	50006
			_

For each name above, please list below all other confinement feeding operations in lowa in which that person has an interest. Check box "None", below, if there are no other confinement feeding operations in lowa in which the above listed person(s) has or have an interest.

Operation Name	Location (¼ ¼, ¼, Section, Tier, Range, Township, County)	City
None [There are no other of	confinements in lowa in which the above listed person(s) has or have a	n interest].
	See Attached	

I hereby certify that the information provided on this form is complete and accurate.

Signature of Applicant(s):

Ky/ An

Date:

8/11/21

Confined Feeding Operations - Kyle Janes 8/5/2021

Site Name	DNR Number	Location (1/4 1/4 Sec, 1/4 Sec, Sec, Twp, Range, County)	City
Home Site	58702	SE, SE, 11, T89N R22W, Alden, Hardin	Alden, IA
110th St. Site	65952	SE, SW, 02, T89N R22W, Alden, Hardin	Alden, IA
120th St. Site	61479	SE, SW, 10, T89N R22W, Alden, Hardin	Alden, IA
125th St. Site	59451	NE, SW, 15, T89N R22W, Alden, Hardin	Alden, IA
C Ave. Site	61480	NW, NW, 10, T89N R22W, Alden, Hardin	Alden, IA
Eide Site	61786	SE, SW, 11, T89N R22W, Alden, Hardin	Alden, IA
Harms Site	57783	SE, NE, 15, T89N R22W, Alden, Hardin	Alden, IA
Rose Grove Swenson	71298	SE, NW, 19, T88N R23W, Rose Grove, Hamilton	Ellsworth, IA
Rose Grove North	71523	SE, SE, 30, T90N, R22W, Oakland, Franklin	Alden, IA
)			
1			

Manure Storage Indemnity Fee Form for Construction Permits

CASHIER'S USE ONLY 0474-542-474A-0431 Facility ID # County

Credit fees to: Kyle Janes

Name of operation: Schiller Site

INSTRUCTIONS:

- 1) Use the 'Total Proposed AUC' from column b), Table 1 (page 4), to select the appropriate fee line in the table below. The 'Total Proposed AUC' is the AUC of the operation.
- 2) Select the animal specie and row number (see examples). Enter the 'New AU' from column c), Table 1 (page 4). The 'New AU' is the number of AU to be added to an existing operation or being proposed with a new operation. <u>Note</u>: If the "Existing AUC" (column a) is 500 AU or less, enter the "Total proposed AUC" (column b) in "New AU" (column c).
- 3) Multiply the 'New AU' by the appropriate 'Fee per AU'. The resulting number is the indemnity fee due.
 - Example 1: An existing swine operation is expanding from an 'Existing AUC' of 1,000 AU to a 'Total Proposed AUC' of 1,800 AU, and has previously paid an indemnity fee for the existing 1,000 AU. Calculate the indemnity fee as follows: The 'Total Proposed AUC' is between 1,000 AU and 3,000 AU; the animal specie is other than poultry; enter 800 AU in the 'New AU' column, row 4, and multiply it by \$ 0.15:

(800 AU) x (\$ 0.15 per AU) = \$ 120.00

• Example 2: An existing poultry operation is expanding from an 'Existing AUC' of 250 AU to a 'Total Proposed AUC' of 2,000 AU and has not paid the indemnity fee for animals housed in the existing buildings. Calculate the indemnity fee as follows: The 'Total Proposed AUC' is between 1,000 AU and 3,000 AU; the animal specie is poultry and the indemnity fee has not previously been paid, enter 2,000 AU in the 'New AU' column on row 3, and multiply it by \$0.06:

(2,000 AU) x (\$ 0.06 per AU) = \$ 120.00

• Example 3: If you are proposing a new swine confinement feeding operation with a 'Total Proposed AUC' of 3,500 AU, enter 3,500 AU in the 'New AU' column, row 6 and multiply it by \$ 0.20:

(3,500 AU) x (\$ 0.20 per AU) = \$ 700.00

Example 4: If you are applying for a construction permit but you are not increasing the AUC of the operation, and has
previously paid the applicable indemnity for the animals housed in the existing buildings, there is no indemnity fee due (\$
0.00). If no indemnity fee is due, do not submit this page.

Total Proposed AUC (After Permit (from column B, Table 1)	Row	Animal species	New AU (from column C Table 1)	x	Fee per AU	Indemnity Fee
Less than 1,000 AU	1	Poultry		х	\$ 0.04 =	
	2	Other		х	\$ 0.10 =	
1,000 AU or more to less than 3,000 AU	3	Poultry		х	\$ 0.06 =	
	4	Other	2160	x	\$ 0.15 =	324.00
3,000 AU or more	5	Poultry		х	\$ 0.08 =	
	6	Other		х	\$ 0.20 =	

Filing Fees Form for Construction Permits

CASHIER'S USE ONLY 0473-542-473A-0431 0474-542-474A-0431 Facility ID # County

Cre	edit fees to: Kyle Janes			
Na	me of operation: Schiller Site			
IN	STRUCTIONS:			
1.	If the operation is applying for a constructi Construction application fee \$250.00. (Note: This fee is non-refundable)	ion permit enclose a payment for the following:		
2.	A manure management plan must be subn Manure management plan filing fee \$ (Note: This fee is non-refundable)	•		
3.	If this is a change in ownership then indem on page 7.	nnity fees must also be paid on the current (existing) total AUC at	the	appropriate rate
	Indemnity fee due to ownership change	ge \$		
4.	Total filing fees: Add the fees paid in items	1, 2 and 3 (above): \$ 500.00		
	SI	UMMARY:		
		Manure Storage Indemnity Fee (see previous page) o be deposited in the Manure Storage Indemnity Fee Fund (474)	\$	324.00
		Total filing fees (see item 4 on this page) o be deposited in the Animal Agriculture Compliance Fund (473)	\$	500.0
		TOTAL DUE:	\$	824.00

Make check payable to: Iowa Department of Natural Resources or Iowa DNR; and send it along with the construction application documents (See Submittal Checklist No. 1 or 2, pages 10-15.) Note: Do not send this fee to the county.

ITEM 10

COUNTY VERIFICATION RECEIPT OF DNR CONSTRUCTION PERMIT APPLICATION

This form provides proof that the County Board of Supervisors has been provided with a complete copy of the construction permit application documents (everything except the fees) for the confinement feeding operation or a complete MMP has been provided to the County because manure will be applied in that county:

Applicant:	Kyle Janes						Telephone:	515-669-1680
Name of ope	eration:	Schiller Site						
Location:	N	IE	SE ()3	T89N R22	2W	Alden	Hardin
	(¼	%) (K) (Se	ection)	(Tier & Ra	nge) (N	ame of Township)	(County)
Documents I	peing subn	nitted to the cou	nty:					
 Attachm all the se Attachm Con Prof Engi In ae doce Attachm 	eent 1 - Ae eparation (eent 2 - Sta struction I fessional E ineering re ddition, if umentation ent 3 - Ma	distances are met tement of desigr Design Statement ngineer (PE) Desi port, constructic	clearly show c, including to certificatio form gn Certification plans and ormed manu- lemdum "A' nt plan (MIV	w the loc hose clai n, submit ion form technica ure stora of this c IP).	ation of the p imed for poin t any of the for al specificatio ge structure ³ construction a	proposed confi its in the mast ollowing (see C ns or an egg was application for	inement feedin er matrix (if ap Checklist No. 1 shwater storage m.	or 2): e structure submit
Revised Docu	iments:	Application		s [Matrix	ММР	Other	
			THIS SECT	ION IS I	RESERVED	FOR THE CO	DUNTY	
explaining wh Public Notice master matrix	hat actions is required c and appli	your County Boa d for <u>all</u> construct ications in counti	ard of Super tion permit es not partie	visors mu applicatio cipating i	ust complete ons, including in the Master	and the deadl g those applica matrix.	lines. ations not requ	urtesy reminder letter" ired to be evaluated with the mendation is required for the
following case				ity 5 mas				includion is required for the
		: feeding operation ment feeding operation				•	oril 1, 2002 that	is applying for a construction
permit.An existir	ng confiner		eration that	was first	constructed	prior to April :		applying for a construction
		edge the county le Board of Supe		this cons	struction per	mit applicatior	n, as specified i	n 567 IAC 65.10 and Iowa Code
COUNTY:	lard	ind						_ FILED
NAME: Y	Com	10, Jus	car					AUG 1 6 2021
	ember of the	he County Board	of Supervise	ors or its	designated o	official/employ	(ee)	
Date: AU	en la		20 21					HARDIN COUNTY AUDIT
		courtesy remind	ler letter wi				ve any questio	ns, please contact the animal
feeding operat	tions (AFO) Program at (71	2) 262-4177	or visit	www.lowaDN	R.gov		



Construction Design Statement (CDS)

Instructions:

- This form is for new or expanding confinement feeding operations with an AUC¹ of more than 500 AU, not required to have a professional engineer (PE)², that are proposing to construct a formed manure storage structure³.
- 2. Complete and submit Sections 1, 2 and 3 (pages 1 to 6).
- Complete and submit Section 4 (page 6) only if you are applying for a construction permit and are constructing three or more confinement feeding operation structures⁴.
- 4. Mail only pages 1 to 6, as instructed on page 6 and 7. Do not mail the remainder of this form.
- 5. If the site-specific design is sealed by a PE², do not use this CDS instead use DNR Form 542-8122.

Section 1 - Information about the proposed formed manure storage structure³(s)

A) Information about the operation:

Name of operation:	Schiller Site				Facility ID No.:		
Location:	NE	SE	03	T89N R22W	Alden	Hardin	
	(1/4 1/4)	(1/4)	(Section)	(Tier & Range)	(Name of Township)	(County)	

B) Description of the proposed formed manure storage structure³. Include dimensions (length, width, or diameter, depth). Indicate if it is aboveground or belowground; covered or uncovered, made of concrete or steel, address location of pit fans, if applicable, and address water line entry into buildings. If necessary attach more pages:

Two 71'10" x 277' x 8' deep, below ground, covered, formed concrete manure storage tanks will be built.

No water lines will enter through the concrete manure storage or floors and all pit fans will be mounted ontop of concrete pump outs

C) Utilizing Rural Water System and Domestic Sewage Disposal

- The proposed facility will utilize rural water and the providing rural water system has been notified and is aware of the proposed increase in water use.
- I understand that no domestic wastewater (toilets, showers, or sinks) or laundry facilities can be discharged to the manure storage structure.
- D) Aerial photos: Aerial photos must be submitted that clearly show the location of all existing and proposed confinement feeding operation structures and show at least a one-mile radius around the structures. The photos must either show roads on the north and south or east and west sides of a section (so that a mile distance is apparent), or include a distance scale.

The photo(s) must show that the proposed structures comply with all statutory minimum required separation distances to the objects listed below:

- Residences (not owned by the permit applicant), churches, businesses, schools, public use areas
- Water wells (depends on type)
- Major water sources, wellhead or cistern of an agricultural drainage well or known sinkholes
- Water sources (other than major water sources) and surface intakes of an agricultural drainage well
- Designated wetlands
- Road right-of-way

The separation distance to each of the above objects must be noted with a straight line between the proposed structure(s) and the object. If any of the above objects is not located within one mile from the proposed structures, note the fact on the photo(s) or use additional pages. (Example: "No agricultural drainage wells within one mile.")

All separation distances that are not clearly in excess of the required minimum separation distance must be measured according to 567 IAC 65.11(9) using standard survey methods. Go to the <u>DNR Fact Sheet Page</u> on our website and select DNR fact sheet "Distance Requirements for Construction" to find the required separation distances. Or, go directly to the <u>Minimum Separation Distances for</u> <u>Construction or Expansion of Confinement Feeding Operation Structures Form</u>. An <u>example aerial photo</u> can be found on pages 18 to 19 of the AFO Construction Permit Application (DNR Form 542-1428), or at the previously listed link.

¹ To determine the AUC see the 'Manure Storage Indemnity Fee' (Form 542-4021) or the 'Construction Permit Application' (Form 542-1428), or visit <u>http://www.iowadnr.gov</u>

² PE is a professional engineer licensed in the state of lowa or a NRCS-Engineer working for the USDA-Natural Resources Conservation Service (NRCS).

³ Formed manure storage structure means a covered or uncovered concrete or steel tank, including concrete pits below the floor.

⁴ Confinement feeding operation structure = A confinement building, a formed or unformed manure storage structure, or an egg washwater storage structure.

<u>Note</u>: If a master matrix is required, the photos must also show that the additional separation distances required for any points claimed in matrix criteria one through ten will be met for the objects listed above. Note the additional separation distance by drawing a straight line between the proposed structures and the matrix item.

-) Karst Determination: Go to DNR AFO Siting Atlas at http://programs.iowadnr.gov/maps/afo/. Search for your site by either scrolling into your location or entering an address or legal description in the bottom search bar. Left click on the location of your proposed structure. Make sure the karst layer box is checked on the map layers. If you cannot access the map, or if you have questions about this issue, contact the AFO Engineer at 712-262-4177. Check one of the following:
 - The site is not in karst or potential karst. Print and enclose the map with the name and location of the site clearly marked. The Siting Atlas has indicated that the site is in karst. The upgraded concrete standards of 567 IAC 65.15(14)"c" must be
 - used. Complete and sign Section 3.H (page 5).
- F) Alluvial Soils Determination: Go to the AFO Siting Atlas as described above. Make sure the alluvial box is checked on the map layers. If you cannot access the map, or if you have questions about this issue, contact DNR Flood Plain at 866-849-0321. Check one of the following:
 - The site is not in alluvial soils. Print and enclose the map with the name and location of the site clearly marked.
 - If the site is in alluvial soils contact DNR Flood Plain at 866-849-0321. You will be required to submit a petition for a declaratory order if less than 1000 AU or request a flood plain determination if 1000 AU or greater. After receiving Flood Plain determination, submit one of the following:
 - Include correspondence from the DNR showing the site is not in 100-year flood plain or does not require a Flood Plain permit.
 - Include copy of the Flood Plain permit if a Flood Plain permit is required.

NOTE: You may not be in a flood plain per DNR, however in a County Flood Hazard Area and need a county permit.

Section 2 - Manure management plan:

An original manure management plan (MMP) is enclosed with this form, even if a MMP was previously filed.

Wher's Name (print) Owner's Signature S/1/11

Section 3 - Construction design standards: The person responsible for constructing the formed manure storage structure(s)³ must complete Section 3.

A) Liquid and semi-liquid manure: The proposed formed manure storage structure³ will be (check one):

- A.1 A non-circular concrete tank, belowground, with walls laterally braced or below the building concrete pit designed according to 567 IAC Chapter 65, Appendix D.
- A.2 A non-circular concrete tank, belowground, walls designed according to MidWest Plan Service (MWPS), publication MWPS-36. Include design calculations.
- A.3 A circular concrete tank, walls designed according to MidWest Plan Service (MWPS), publication MWPS TR-9. Include design calculations.
- A.4 🔲 Will be made of steel, constructed aboveground according to the manufacturer's recommendations.

B) Dry manure: The proposed formed manure storage structure³ will be (check one):

B.1 An aboveground concrete tank, with walls designed according to MWPS-36. Include design calculations.

- B.2 Will be made of steel, constructed aboveground according to the manufacturer's recommendations.
- B.3 Will be a belowground or partially belowground concrete tank, with walls laterally braced designed according to 567 IAC Chapter 65, Appendix D or MWPS-36. Include design calculations.

C) Details of the proposed design: Submit an additional completed copy of this page 3 for each formed manure storage structure³ that have <u>different</u> dimensions. Complete all of the following information:

Number of buildings: two Building name: swine finisher

	Length	Width	Height or depth	Wall thickness	Diameter (circular tanks only)	
Feet	277	71	8	0	N/A	
Inches		10		8	N/A	

jimensions of proposed formed manure storage structure³

To determine the appropriate vertical steel in walls, first check one of the following boxes (must check one):

- a. To use Tables D-1 and D-2 (on pages 7-8), backfilling of walls shall be performed with gravel, sand, silt, and clay mixtures (less than 50 percent fines), with coarse sand with silt or clay (less than 50 percent fines), or cleaner granular material (see page 9 for the unified soils classification). You will need to submit a copy of a USDA soil survey map with the proposed location of the formed manure storage structures³ clearly marked showing the unified soil classification; or a statement signed by a qualified organization or NRCS staff.
- b. X Use Tables D-3 and D-4 (on pages 8-9) if backfilling of walls will be performed with soils that are unknown or with low plasticity silts and clays with some sand or gravel (50 percent or more fines); or fine sands with silt or clay (less than 50 percent fines); or low to medium plasticity silts and clays with little sand or gravel (50 percent or more fines); or high plasticity silts and clays (see page 9 for unified soils classification). You must use Tables D-3 and D-4 if you do not submit the soils information requested in box "a", above.

Maximum spacing of steel, in inches

		Proposed vertical steel in	walls (see boxes "a" and "b", a	above]	
Description of reinforcing steel in walls	Walls where vehicles are <u>not</u> allowed within 5 feet (use Table D-1) ^a	All walls with pumpout ports and walls where vehicles are allowed within 5 feet (use Table D-2) ^a	Walls where vehicles are <u>not</u> allowed within 5 feet (use Table D-3) ^b	All walls with pumpout ports and walls where vehicles are allowed within 5 feet (use Table D-4) ^b	Proposed horizontal steel in walls (use Table D-5)
Grade 40, No. 4					
Grade 40, No. 5					
Grade 60, No. 4			10	9	12
Grade 60, No. 5					

D) Aboveground tanks or partially aboveground tanks: Liquid and semi-liquid manure (check the following box):

If the proposed tank is to be constructed **aboveground or partially aboveground** and will have an external outlet or inlet below the liquid level, the tank will also be constructed according to the 567 IAC 65.15(20).

E) Steel Tanks: Certification that the tank will be constructed according to the tank manufacturer's specifications:

Name of tank manufacturer company:

Address:

Telephone:

Fax:

F) Additional construction design standards:

To determine the additional requirements set forth in 567 IAC 65.15(14) that would apply to the proposed formed manure storage structure³, check any of the following 3 boxes based on the information entered on Sections 3.A or 3.B (page 2):

If you checked boxes A.1, A.2, A.3 or B.3 (on page 2) <u>all</u> of the following 15 additional requirements apply. Complete the numbered items 1 to 15 (below).

If you checked box B.1 (on page 2), only the requirements of numbered items 1, 3, 4, 5, 6, 8 and 12 apply and need to check those boxes (below).

If you checked boxes A.4 or B.2 (on page 2) and the steel tank will have a concrete floor, only the requirements of numbered items 1, 2, 3, 4, 5, 8, 9, 12, apply and need to check those boxes (below).

Additional Requirements that will be followed during construction of the formed manure storage structure(s)³:

- 1. Site preparation (check the following box):
 - The finished subgrade of a formed manure storage structure shall be graded and compacted to provide a uniform and level base and shall be free of vegetation, manure and debris. For the purpose of this subrule, "uniform" means a finished subgrade with similar soils.
- 2. Groundwater separation requirements (check one of the following boxes):
 - When the groundwater table, as determined in 65.15(7)"c," is above the bottom of the formed structure, a drain tile shall be installed along the footings to artificially lower the groundwater table pursuant to 65.15(7)"b"(2). The drain tile shall be placed within 3 feet of the footings as indicated in Appendix D, Figure D-1, at the end of this chapter and shall be covered with a minimum of 2 inches of gravel, granular material, fabric or a combination of these materials to prevent plugging the drain tile. A device to allow monitoring of the water in the drainage tile lines installed to lower the groundwater table and a device to allow shutoff of the drainage tile lines shall be installed if the drainage tile lines do not have a surface outlet accessible on the property where the formed manure storage structure is located. **Perimeter tiles must be tied into existing tile, day light, or have an operating sump pump installed in tile riser. Perimeter tiles CANNOT dead end at riser or monitoring port.**
 - In lieu of the drain tile, a certification signed by a PE², a groundwater professional certified pursuant to 567 Chapter 134, or a qualified staff from NRCS, is being submitted indicating that the groundwater elevation, according to 65.15(7)"c", is below the bottom of the formed structure.
- 3. Minimum as-placed concrete compressive strength (check the following box):
 - All concrete shall have the following minimum as-placed compressive strengths and shall meet American Society for Testing and Materials (ASTM) standard ASTM C 94: 4,000 pounds per square inch (psi) for walls, floors, beams, columns and pumpouts and 3,000 psi for the footings. The average concrete strength by testing shall not be below design strength. No single test result shall be more than 500 psi less than the minimum compressive strength.
- 4. Cement and aggregates specifications (check the following box):
 - Cementitious materials shall consist of Portland cement conforming to ASTM C 150. Aggregates shall conform to ASTM C 33. Blended cements in conformance with ASTM C 595 are allowed only for concrete placed between March 15 and October 15. Portland-pozzolan cement or Portland blast furnace slag blended cements shall contain at least 75 percent, by mass, of Portland cement.
- 5. Concrete consolidation and vibration requirements (check the following box):
 - All concrete placed for walls shall be consolidated or vibrated, by manual or mechanical means, or a combination, in a manner which meets ACI 309.
- 6. Minimum rebar specifications: (check the following box):
 - All rebar used shall be a minimum of grade 40 steel. All rebar, with the exception of rebar dowels connecting the walls to the floor or footings, shall be secured and tied in place prior to the placing of concrete.
- 7. Wall reinforcement placement specifications (check the following box):
 - All wall reinforcement shall be placed so as to have a rebar cover of 2 inches from the inside face of the wall for a belowground manure storage structure. Vertical wall reinforcement should be placed closest to the inside face. Rebar placement shall not exceed tolerances specified in ACI 318.
- 8. Minimum floor specifications. Complete part a) and b):

a) Floor thickness requirements (check the following box):

- The floor slab shall be a minimum of 5 inches thick. Nondestructive methods to verify the floor slab thickness may be required by the department. The results shall indicate that at least 95 percent of the floor slab area meets the minimum required thickness. In no case shall the floor slab thickness be less than 4½ inches.
- b) The floor slab reinforcement shall be located in the middle of the thickness of the floor slab (check one of the following boxes):
 Formed manure storage structures with a depth of 4 feet or more shall have primary reinforcement consisting of a minimum of #4 rebar placed a maximum of 18 inches on center in each direction placed in a single mat.
 - Formed manure storage structure with a depth less than 4 feet shall have shrinkage reinforcement consisting of a minimum of 6 × 6-W1.4 × W1.4 welded wire fabric.

- 9. Minimum footing specifications (check the following box):
 - The footing or the area where the floor comes in contact with the walls and columns shall have a thickness equal to the wall thickness, but in no case be less than 8 inches, and the width shall be at least twice the thickness of the footing. All exterior walls shall have footings below the frostline. Tolerances shall not exceed -½ inch of the minimum footing dimensions.
- 10. Requirement to connect walls to footings (check one of the following boxes):
 - The vertical steel of all walls shall be extended into the footing, and be bent at 90°, OR
 - A separate dowel shall be installed as a #4 rebar that is bent at 90° with at least 20 inches of rebar in the wall and extended into the footing within 3 inches of the bottom of the footing and extended at least 3 inches horizontally, as indicated in Appendix D, Figure D-1 (page 10). Dowel sparing (hend or extended) that here the
 - Appendix D, Figure D-1 (page 10). Dowel spacing (bend or extended) shall be the same as the spacing for the vertical rebar. As an alternative to the 90°bend, the dowel may be extended at least 12 inches into the footing, with a minimum concrete cover of 3 inches at the bottom, as indicated in Appendix D, Figure D-1 (page 10). Dowel spacing (bend or extended) shall be
 - In lieu of dowels, mechanical means or alternate methods may be used as anchorage of interior walls to footings. Please submit structural calculations and details of this proposal.
- Concrete forms specifications (check the following box):
 All walls shall be formed with rigid forming systems and shall not be earth-formed. Form ties shall be <u>non</u>-removable.
- 12. Curing of concrete requirements (check the following box):

All concrete shall be cured for at least seven days after placing, in a manner which meets ACI 308, by maintaining adequate moisture or preventing evaporation. Proper curing shall be done by ponding, spraying or fogging water; or by using a curing compound that meets ASTM C 309; or by using wet burlap, plastic sheets or similar materials.

13. Construction joints and waterstops specifications (check the following box):

All construction joints in exterior walls shall be constructed to prevent discontinuity of steel and have properly spliced rebar placed through the joint. Waterstops shall be installed in all areas where fresh concrete will meet hardened concrete as indicated in Appendix D, Figures D-1 and D-2, at the end of this chapter. The waterstops shall be made of plastic, rolled bentonite or similar materials approved by the department.

- 14. Backfilling of walls specifications (check the following box):
 - Backfilling of the walls shall not start until the floor slats or permanent bracing have been installed. Backfilling shall be performed with material free of vegetation, large rocks or debris.
- Additional design requirements (check the following box, if applicable):
 A formed manure storage structure with a depth greater than 12 feet shall be designed by a PE or an NRCS engineer.
- G) Construction Certification: The person responsible for constructing the formed manure storage structure³ must sign this page. Any change(s) to the specifications of the formed manure storage structure must be first approved by DNR:


"I hereby certify that I have read and understand the minimum design and construction standards of Iowa Code chapter 459, Subchapter III, and the 567 Iowa Administrative Code (IAC) 65.15(14) "Minimum concrete standards" or 567 IAC 65 (if other than concrete)." The proposed formed manure storage structure(s)³ at the operation:

Name of operation: Schiller S	ite	County: Hardin	
Owner's name: Kyle	Janes	county	
will be constructed in accordan	ce with these minimum requirements. Included with	h this certification are:	
	anure storage structure ³ that have different dimension ions)		
Brent V Rastetter (Print лате)	(Signature)		
Quality Ag, Inc. (Company)	15481 Hwy D20, Alden, IA 50006 (Address)		xt. 11

(See page 7 for mailing instructions)

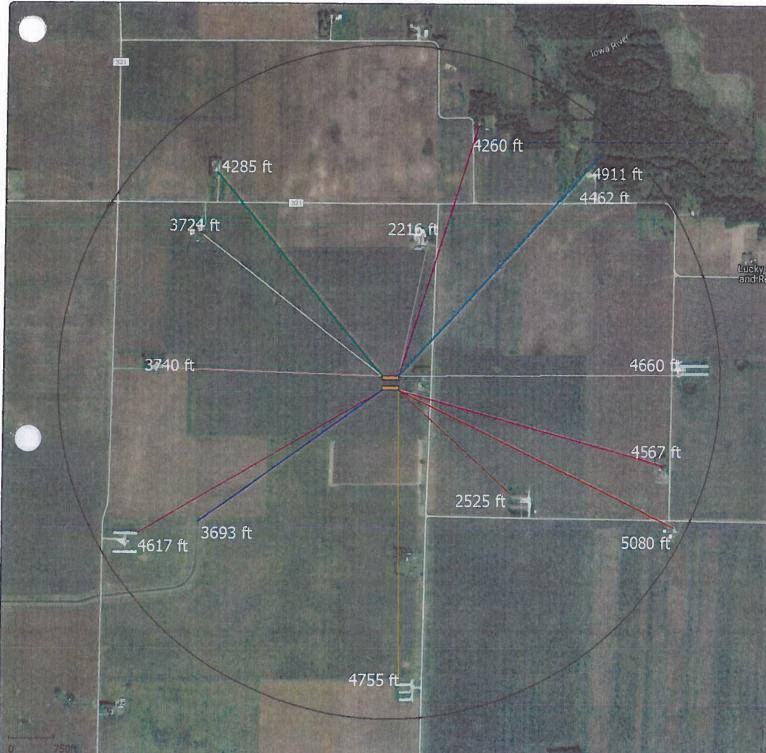
Schiller Site

Site Placement



Schiller Site

Site Placement



No Well within 100' No Public Use within 4001' No Wetlands within 4001' No HQ & Protected Water within 2000'


 Dæ^{+-•} 8/5/21

 Si
 Site

 Haruin County, IA

 Section 03, T89N, R22W

Grower : Schiller Site Farm : Site Placement Field : Distance



Map Info

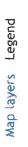
Mail

Bookmarks

Measure

Basemaps









2010

2018

0 2021

Sinkhole or Potential Karst 5

Sinkhole w/ 1000 ft radius Karst and Potential Karst

🗔 🌐 Ag Drainage Well

Wells 5

Public Water Supply Well

🕀 IGS GeoSam Well

🌄 Water Use Well

🕀 Private Well Tracking System

🗬 Agricultural Drainage Well

County or Test Well

Plugged Well

Animal Feeding Operation Σ

🌗 Active, Confined/Open

🙆 Active, Confinement

Active, Open Feedlot

Inactive

Public Drainage Infrastructure

Drainage Districts

https://programs.iowadnr.gov/maps//afo/



Natione' Flood Hazard Layer FIRMette

93°25'39"W 42°33'7"N



Legend

SEE FIS REPORT FOR DETAILED LEGEND AND INDEX MAP FOR FIRM PANEL LAYOUT Without Base Flood Elevation (BFE) Zone A. V. A99

With BFE or Depth Zone AE. 40, AH. VE. AR **Regulatory Floodway**

HAZARD AREAS

SPECIAL FLOOD

0.2% Annual Chance Flood Hazard, Area of 1% annual chance flood with average depth less than one foot or with drainag areas of less than one square mile 2nuc

Future Conditions 1% Annual Chance Flood Hazard Zon A

Area with Flood Risk due to Levee ${\rm Zone}\,\rho$ Area with Reduced Flood Risk due to Levee. See Notes. Zonu X

OTHER AREAS OF FLOOD HAZARD

NO SCREEN Area of Minimal Flood Hazard Zonex **Effective LOMRs**

Area of Undetermined Flood Hazard Zone **OTHER AREAS**

---- Channel, Culvert, or Storm Sewer GENERAL

Cross Sections with 1% Annual Chance STRUCTURES ITITIT Levee, Dike, or Floodwall Water Surface Elevation (B) 20.2 17.5

Base Flood Elevation Line (BFE) Coastal Transect Baseline Jurisdiction Boundary Coastal Transect Limit of Study

Hydrographic Feature **Profile Baseline** OTHER FEATURES

Digital Data Available

z

No Digital Data Available Unmapped

MAP PANELS

The pin displayed on the map is an approximate point selected by the user and does not represe an authoritative property location.

This map complies with FEMA's standards for the use of The basemap shown complies with FEMA's basemap digital flood maps if it is not void as described below. accuracy standards The flood hazard information is derived directly from the authoritative NFHL web services provided by FEMA. This map reflect changes or amendments subsequent to this date and time. The NFHL and effective information may change or was exported on 8/12/2021 at 11:56 AM and does not become superseded by new data over time. This map image is void if the one or more of the following map elements do not appear: basemap imagery, flood zone labels, legend, scale bar. map creation date, community identifiers, FIRM panel number, and FIRM effective date. Map images for unmapped and unmodernized areas cannot be used for redulatory number

93°25'1"W 42°32'40"N

1:6,000

Feet 2 000

1 500

1 000

500

250



Hardin County 190874

AREA OF MINIMAL FLOOD HAZARD

APPENDIX C MASTER MATRIX

Proposed Site Characteristics

The following scoring criteria apply to the site of the proposed confinement feeding operation. Mark <u>one</u> score under each criterion selected by the applicant. The proposed site must obtain a minimum overall score of 440 and a score of 53.38 in the "air" subcategory, a score of 67.75 in the "water" subcategory and a score of 101.13 in the "community impacts" subcategory.

- 1. Additional separation distance, above minimum requirements, from proposed confinement structure to the closest:
 - * Residence not owned by the owner of the confinement feeding operation,
 - * Hospital,
 - * Nursing home, or
 - * Licensed or registered child care facility.

2216-1875= 341	Score	Air	Water	Community
250 feet to 500 feet	(25)	16.25		8.75
501 feet to 750 feet	45	29.25		17.50
751 feet to 1,000 feet	65	42.25		22.75
1,001 feet to 1,250 feet	85	55.25		29.75
1,251 feet or more	100	65.00		35.00

- (A) Refer to the construction permit application package to determine the animal unit capacity (or animal weight capacity if an expansion) of the proposed confinement feeding operation. Then refer to Table 6 of 567--Chapter 65 to determine minimum required separation distances.
- (B) The department will award points only for the single building, of the four listed above, closest to the proposed confinement feeding operation.
- (C) "Licensed child care center" a facility licensed by the department of human services providing child care or preschool services for seven or more children, except when the facility is registered as a child care home.
- (D) "Registered child development homes" child care providers certify that they comply with rules adopted by the department of human services. This process is voluntary for providers caring for five or fewer children and mandatory for providers caring for six or more children.
- (E) A full listing of licensed and registered child care facilities is available at county offices of the department of human services.
- Additional separation distance, above minimum requirements, from proposed confinement structure to the closest public use area.

1501+2500 = Non WHAM MADI	Score	Air	Water	Community
250 feet to 500 feet	5	2.00		3.00
501 feet to 750 feet	10	4.00		6.00
751 feet to 1,000 feet	15	6.00		9.00
1,001 feet to 1,250 feet	20	8.00		12.00
1,251 feet to 1,500	25	10.00		15.00
1,501 feet or more	(30)	12.00		18.00

- (A) Refer to the construction permit application package to determine the animal unit capacity (or animal weight capacity if an expansion) of the proposed confinement feeding operation. Then refer to Table 6 of 567--Chapter 65 to determine minimum required separation distances.
- (B) "Public use area" a portion of land owned by the United States, the state, or a political subdivision with facilities which attract the public to congregate and remain in the area for significant periods of time. Facilities include, but are not limited to, picnic grounds, campgrounds, cemeteries, lodges, shelter houses, playground equipment, lakes as listed in Table 2 of 567--Chapter 65, and swimming beaches. It does not include a highway, road right-of-way, parking areas, recreational trails or other areas where the public passes through, but does not congregate or remain in the area for significant periods of time.

- 3. Additional separation distance, above minimum requirements, from proposed confinement structure to the closest:
 - * Educational institution,
 - * Religious institution, or
 - * Commercial enterprise.

· Commercial enterprise.						
1501+1873= Non within 3570	Score	Air	Water	Community		
250 feet to 500 feet	5	2.00		3.00		
501 feet to 750 feet	10	4.00		6.00		
751 feet to 1,000 feet	15	6.00		9.00		
1,001 feet to 1,250 feet	20	8.00		12.00		
1,251 feet to 1,500	25	10.00		15.00		
1,501 feet or more	(30)	12.00		18.00		

- (A) Refer to the construction permit application package to determine the animal unit capacity (or animal weight capacity if an expansion) of the proposed confinement feeding operation. Then refer to Table 6 of 567--Chapter 65 to determine minimum required separation distances.
- (B) The department will award points only for the single building, of the three listed above, closest to the proposed confinement feeding operation.
- (C) "Educational institution" a building in which an organized course of study or training is offered to students enrolled in kindergarten through grade 12 and served by local school districts, accredited or approved nonpublic schools, area educational agencies, community colleges, institutions of higher education under the control of the state board of regents, and accredited independent colleges and universities.
- (D) "Religious institution" a building in which an active congregation is devoted to worship.
- (E) "Commercial enterprise" a building which is used as a part of a business that manufactures goods, delivers services, or sells goods or services, which is customarily and regularly used by the general public during the entire calendar year and which is connected to electric, water, and sewer systems. A commercial enterprise does not include a farm operation.

4. Additional separation distance, above minimum requirement of 500 feet, from proposed confinement structure to the closest water source.

3693-500= 3193	Score	Air	Water	Community
250 feet to 500 feet	5		5.00	
501 feet to 750 feet	10		10.00	
751 feet to 1,000 feet	15		15.00	
1,001 feet to 1,250 feet	20		20.00	
1,251 feet to 1,500	25		25.00	
1,501 feet or more	(30)		30.00	

"Water source" - a lake, river, reservoir, creek, stream, ditch, or other body of water or channel having definite banks and a bed with water flow, except lakes or ponds without an outlet to which only one landowner is riparian.

 Separation distance of 300 feet or more from the proposed confinement structure to the nearest thoroughfare.

	Score	Air	Water	Community
300 feet or more	30	9.00		21.00

- (A) "Thoroughfare" a road, street, bridge, or highway open to the public and constructed or maintained by the state or a political subdivision.
- (B) The 300-foot distance includes the 100-foot minimum setback plus additional 200 feet.
- 6. Additional separation distance, above minimum requirements, from proposed confinement structure to the closest critical public area.

500+2500-NOM	within 3000'	Score	Air	Water	Community
500 feet or more		(10)	4.00		6.00

- (4) All critical public areas as defined in 567--65.1(455B), are public use areas, and therefore subject to public use area minimum separation distances.
- (B) Refer to the construction permit application package to determine the animal unit capacity (or animal weight capacity if an expansion) of the proposed confinement feeding operation. Then refer to Table 6 of 567--Chapter 65 to determine minimum required separation distance.

7. Proposed confinement structure is at least two times the minimum required separation distance from all private and public water wells.

	Score	Air	Water	Community			
Two times the minimum separation distance	30		24.00	6.00			
Peter to Table 6 of 567. Chapter 65 for minimum required congration distances to wells							

Refer to Table 6 of 567--Chapter 65 for minimum required separation distances to wells.

8. Additional separation distance, above the minimum requirement of 1,000 feet, from proposed confinement structure to the closest:

- * Agricultural drainage well,
- * Known sinkhole, or
- * Major water source.

$4911 - 1000 = 3911^{11}$	Score	Air	Water	Community
250 feet to 500 feet	5	0.50	2.50	2.00
501 feet to 750 feet	10	1.00	5.00	4.00
751 feet to 1,000 feet	15	1.50	7.50	6.00
1,001 feet to 1,250 feet	20	2.00	10.00	8.00
1,251 feet to 1,500 feet	25	2.50	12.50	10.00
1,501 feet to 1,750 feet	30	3.00	15.00	12.00
1,751 feet to 2,000 feet	35	3.50	17.50	14.00
2,001 feet to 2,250 feet	40	4.00	20.00	16.00
2,251 feet to 2,500 feet	45	4.50	22.50	18.00
2,501 feet or more	50	5.00	25.00	20.00

(A) The department will award points only for the single item, of the three listed above, that is closest to the proposed confinement feeding operation.

(B) "Agricultural drainage wells" - include surface intakes, cisterns and wellheads of agricultural drainage wells.

- (C) "Major water source" a lake, reservoir, river or stream located within the territorial limits of the state, or any marginal river area adjacent to the state which can support a floating vessel capable of carrying one or more persons during a total of a six-month period in one out of ten years, excluding periods of flooding. Major water sources in the state are listed in Tables 1 and 2 in 567--Chapter 65.
- 9. Distance between the proposed confinement structure and the nearest confinement facility that has a submitted department manure management plan.

	Score	Air	Vvater	Community	
Three-quarter of a mile or more (3,960 feet)	25	7.50	7.50	10.00	
Confinement facilities include swine, poultry, and dair	y and beef	cattle.			

10. Separation distance from proposed confinement structure to closest:

- * High quality (HQ) waters,
- * High quality resource (HQR) waters, or
- * Protected water areas (PWA)

is at least two times the minimum required separation distance

1000x2= Non within 2000'	Scare	Air	Water	Community
Two times the minimum separation distance	(30)		22.50	7.50

(A) The department will award points only for the single item, of the three listed above, closest to the proposed confinement feeding operation.

(B) HQ waters are identified in 567--Chapter 61.

(C) HQR waters are identified in 567--Chapter 61.

- (D) A listing of PWAs is available at: http://www.iowadnr.gov/Recreation/CanoeingKayaking/StreamCare/ProtectedWaterAreas.aspx
- **11.** Air quality modeling results demonstrating an annoyance level less than 2 percent of the time for residences within two times the minimum separation distance.

	Score	Air	Water	Community	
University of Minnesota OFFSET model results demonstrating an annoyance level less than 2 percent of the time	10	6.00		4.00e	

(A) OFFSET can be found at

http://www.extension.umn.edu/agriculture/manure-management-and-air-guality/feedlots-and-manure-storage/offs et-odor-from-feedlots/. For more information, contact Dr. Larry Jacobson, University of Minnesota, (612) 625-8288, jacob007@tc.umn.edu.

(B) A residence that has a signed waiver for the minimum separation distance cannot be included in the model. (C) Only

the OFFSET model is acceptable until the department recognizes other air quality models

12. Liquid manure storage structure is covered.

	Score	Air	Water	Community
Covered liquid manure storage	(30)	27.00		3.00

(A) "Covered" - organic or inorganic material, placed upon an animal feeding operation structure used to store manure, which significantly reduces the exchange of gases between the stored manure and the outside air. Organic materials include, but are not limited to, a layer of chopped straw, other crop residue, or a naturally occurring crust on the surface of the stored manure. Inorganic materials include, but are not limited to, wood, steel, aluminum, rubber, plastic, or Styrofoam. The materials shall shield at least 90 percent of the surface area of the stored manure from the outside air. Cover shall include an organic or inorganic material which current scientific research shows reduces detectable odor by at least 75 percent. A formed manure storage structure directly beneath a floor where animals are housed in a confinement feeding operation is deemed to be covered.
(B) The design, operation and maintenance plan for the manure cover must be in the construction permit application and made a condition in the approved construction permit.

13. Construction permit application contains design, construction, operation and maintenance plan for emergency containment area at manure storage structure pump-out area.

	Score	Air	Water	Community
Emergency containment area	20		18.00	2.00

- (A) The emergency containment area must be able to contain at least 5 percent of the total volume capacity of the manure storage structure.
- (B) The emergency containment area must be constructed on soils that are fine-grained and have low permeability.
- (C) If manure is spilled into the emergency containment area, the spill must be reported to the department within six hours of onset or discovery.
- (D) The design, construction, operation and maintenance plan for the emergency containment area must be in the construction permit application and made a condition in the approved construction permit.
- 14. Installation of a filter(s) designed to reduce odors from confinement building(s) exhaust fan(s).

	Score	Air	Water	Community	
Installation of filter(s)	10	8.00		2.00	
The design exercises and maintainence plan for the filter(a) mus	بطلا منا مطالب		tion normal	A month a shine	

The design, operation and maintenance plan for the filter(s) must be in the construction permit application and made a condition in the approved construction permit.

15. Utilization of landscaping around confinement structure.

	Score	Air	Water	Community			
Utilization of Landscaping	20	10.00		10.00			
The design, operation and maintenance plan for the landscaping must be in the construction permit							

application and made a condition in the approved construction permit. The design should contain at least three rows of trees and shrubs, of both fast and slow-growing species that are well suited for the site.

16. Enhancement, above minimum requirements, of structures used in stockpiling and composting activities, such as an impermeable pad and a roof or cover.

	Score	Air	Water	Community
Stockpile and compost facility enhancements	(30)	9.00	18.00	3.00

- (A) The design, operation and maintenance plan for the stockpile or compost structure enhancements must be in the construction permit application and made a condition in the approved construction permit.
- (B) The stockpile or compost structures must be located on land adjacent or contiguous to the confinement building.
- **17.** Proposed manure storage structure is formed

	Segre	Air	Water	Community
Formed manure storage structure	(30)		27.00	3.00

- (A) "Formed manure storage structure" -a covered or uncovered impoundment used to store manure from an animal feeding operation, which has walls and a floor constructed of concrete, concrete block, wood, steel, or similar materials. Similar materials may include, but are not limited to, plastic, rubber, fiberglass, or other synthetic materials. Materials used in a formed manure storage structure shall have the structural integrity to withstand expected internal and external load pressures.
- (B) The design, operation and maintenance plan for the formed manure storage structure must be in the construction permit application and made a condition in the approved construction permit.

18. Manure storage structure is aerated to meet departmental standards as an aerobic structure, if aeration is not already required by the department.

	Score	Air	Water	Community	
Aerated manure storage structure	10	8.00		2.00	

- (A) Aerobic structure an animal feeding operation structure other than an egg wash water storage structure which relies on aerobic bacterial action which is maintained by the utilization of air or oxygen and which includes aeration equipment to digest organic matter. Aeration equipment shall be used and shall be capable of providing oxygen at a rate sufficient to maintain an average of 2 milligrams per liter dissolved oxygen concentration in the upper 30 percent of the depth of manure in the structure at all times.
- (B) The design, operation and maintenance plan for the aeration equipment must be in the construction permit application and made a condition in the approved construction permit.
- **19.** Proposed confinement site has a suitable truck turnaround area so that semitrailers do not have to back into the facility from the road

	Score	;	Air	Water	Community
Truck turnaround	20				20.00
		7			

- (A) The design, operation and maintenance plan for the truck turn around area must be in the construction permit application and made a condition in the approved construction permit.
- (B) The turnaround area should be at least 120 feet in diameter and be adequately surfaced for traffic in inclement weather.
- 20. Construction permit applicant's animal feeding operation environmental and worker protection violation history for the last five years at all facilities in which the applicant has an interest.

	Sagre	Air	Water	Community	1
No history of Administrative Orders in last five years	(30)			30.00	

- (A) "Interest" means ownership of a confinement feeding operation as a sole proprietor or a 10 percent or more ownership interest held by a person in a confinement feeding operation as a joint tenant, tenant in common, shareholder, partner, member, beneficiary or other equity interest holder. Ownership interest is an interest when it is held either directly, indirectly through a spouse or dependent child, or both.
- (B) An environmental violation is a final Administrative Order (AO) from the department of natural resources or final court ruling against the construction permit applicant for environmental violations related to an animal feeding operation. A Notice of Violation (NOV) does not constitute a violation.
- 21. Construction permit applicant waives the right to claim a Pollution Control Tax Exemption for the life of the proposed confinement feeding operation structure.

	Score	Air	Water	Community
Permanent waiver of Pollution Control Tax Exemption	5			5.00

- (A) Waiver of Pollution Control Tax Exemption is limited to the proposed structure(s) in the construction permit application.
- (B) The department and county assessor will maintain a record of this waiver, and it must be in the construction permit application and made a condition in the approved construction permit.
- 22. Construction permit applicant can lawfully claim a Homestead Tax Exemption on the site where the proposed confinement structure is to be constructed

- OR -

the construction permit applicant is the closest resident to the proposed confinement structure.

	Score	Air	VVater	Community	
Site qualifies for Homestead Tax Exemption or permit application is closest resident to proposed structure	ant 25			25.00	

- (A) Proof of Homestead Tax Exemption is required as part of the construction permit application.
- (B) Applicant includes persons who have ownership interests. "Interest" means ownership of a confinement feeding operation as a sole proprietor or a 10 percent or more ownership interest held by a person in a confinement feeding operation as a joint tenant, tenant in common, shareholder, partner, member, beneficiary or other equity interest holder. Ownership interest is an interest when it is held either directly, indirectly through a spouse or dependent child, or both.

23. Construction permit applicant can lawfully claim a Family Farm Tax Credit for agricultural land where the proposed confinement feeding operation is to be located pursuant to Iowa Code chapter 425A.

	Secre	Air	Water	Community	
Family Farm Tax Credit qualification	(25)			25.00	

Applicant includes persons who have ownership interests. "Interest" - means ownership of a confinement feeding operation as a sole proprietor or a 10 percent or more ownership interest held by a person in a confinement feeding operation as a joint tenant, tenant in common, shareholder, partner, member, beneficiary or other equity interest holder. Ownership interest is an interest when it is held either directly, indirectly through a spouse or dependent child, or both.

24. Facility size.

5400x.4= 2160 AU	Score	Air	Water	Community
1 to 2,000 animal unit capacity	20			20.00
2,001 to 3,000 animal unit capacity	(10)			10.00
3,001 animal unit capacity or more	0			0.00

- (A) Refer to the construction permit application package to determine the animal unit capacity of the proposed confinement structure at the completion of construction.
- (B) If the proposed structure is part of an expansion, animal unit capacity (or animal weight capacity) must include all animals confined in adjacent confinement structures.
- (C) Two or more animal feeding operations under common ownership or management are deemed to be a single animal feeding operation if they are adjacent or utilize a common area or system for manure disposal. In addition, for purposes of determining whether two or more confinement feeding operations are adjacent, all of the following must apply:
 - (a) At least one confinement feeding operation structure must be constructed on and after May 21, 1998.
 - (b) A confinement feeding operation structure which is part of one confinement feeding operation is separated by less than a minimum required distance from a confinement feeding operation structure which is part of the other confinement feeding operation. The minimum required distance shall be as follows:
 - (1) 1,250 feet for confinement feeding operations having a combined animal unit capacity of less than 1,000 animal units.
 - (2) 2,500 feet for confinement feeding operations having a combined animal unit capacity of 1,000 animal units or more.
- 25. Construction permit application includes livestock feeding and watering systems that significantly reduce manure volume.

	Score	Air	Water	Community
Wet/dry feeders or other feeding and watering systems that significantly reduce manure volume	25		12.50	12.50

The design, operation and maintenance plan for the feeding system must be in the construction permit application and made a condition in the approved construction permit.

Proposed Site Operation and Manure Management Practices

The following scoring criteria apply to the operation and manure management characteristics of the proposed confinement feeding operation. Mark <u>one</u> score under each criterion that best reflects the characteristics of the submitted manure management plan.

26. Liquid or dry manure (choose only one subsection from subsections "a" - "e" and mark one score in that subsection).

		Score	Air	Water	Community
a.	Bulk dry manure is sold under Iowa Code Chapter 200A and surface-applied	15		15.00	
	Bulk dry manure is sold under lowa Code Chapter 200A and incorporated on the same date it is land-applied	30	12.00	12.00	6.00
1.		·			
b.	Dry manure is composted and land-applied under the requirements of an approved department manure management plan	10	4.00	4.00	2.00
	Dry manure is composted and sold so that no manure is applied under the requirements of an approved department manure management plan	30	12.00	12.00	6.00
	Blathene disector is used to serve the server from server and	· · · · ·			
C.	Methane digester is used to generate energy from manure and remaining manure is surface-applied under the requirements of an approved department manure management plan	10	3.00	3.00	4.00
	After methane digestion is complete, manure is injected or incorporated on the same date it is land-applied under the requirements of an approved department manure management plan	30	12.00	12.00	6.00
d.	Dry manure is completely burned to generate energy and no remaining manure is applied under the requirements of an approved department manure management plan	30	9.00	9.00	12.00
	Some dry manure is burned to generate energy, but remaining manure is land-applied and incorporated on the same date it is land applied	30	12.00	12.00	6.00
е.	Injection or incorporation of manure on the same date it is land-applied	30	12.00	12.00	6.00

(A) Choose only ONE line from subsection "a", "b," "c," "d," or "e" above and mark only one score in that subsection.
 (B) The injection or incorporation of manure must be in the construction permit application and made a condition in the approved construction permit.

(C) If an emergency arises and injection or incorporation is not feasible, prior to land application of manure the applicant must receive a written approval for an emergency waiver from a department field office to surface-apply manure.

(D) Requirements pertaining to the sale of bulk dry manure under pursuant to Iowa Code chapter 200A must be incorporated into the construction permit application and made a condition of the approved construction permit.
 (E) The design, operation and maintenance plan for utilization of manure as an energy source must be in the construction permit application and made a condition in the approved construction permit.

(F) The design, operation and maintenance plan for composting facilities must be in the construction permit application and made a condition in the approved construction permit.

27. Land application of manure is based on a two-year crop rotation phosphorus uptake level.

······································	Score	Air	Water	Community
Two-year phosphorus crop uptake application rate	10		10.00	

- (A) Land application of manure cannot exceed phosphorus crop usage levels for a two-year crop rotation cycle.
- **'B)** The phosphorus uptake application rates must be in the construction permit application and made a condition in the approved construction permit.

28. Land application of manure to farmland that has USDA Natural Resources Conservation Service (NRCS) approved buffer strips contiguous to all water sources traversing or adjacent to the fields listed in the manure management plan.

	Score	Air	_Water	Community	
Manure application on farmland with buffer strips	10		8.00	2.00	

- (A) The department may request NRCS maintenance agreements to ensure proper design, installation and maintenance of filter strips. If a filter strip is present but not designed by NRCS, it must meet NRCS standard specifications.
- (B) The application field does not need to be owned by the confinement facility owner to receive points.
- (C) On current and future manure management plans, the requirement for buffer strips on all land application areas must be in the construction permit application and made a condition in the approved construction permit.
- 29. Land application of manure does not occur on highly erodible land (HEL), as classified by the USDA NRCS.

	Score	Air	Water	Community
No manure application on HEL farmland	10		10.00	
		••	11 41	

Manure application on non-HEL farmland must be in the construction permit application and made a condition in the approved construction permit.

- **30.** Additional separation distance, above minimum requirements (0 or 750 feet, see below), for the land application of manure to the closest:
 - * Residence not owned by the owner of the confinement feeding operation,
 - Hospital,
 - * Nursing home, or
 - * Licensed or registered child care facility.

	Score	Air	Water	Community
Additional separation distance of 200 feet	5	3.25		1.75
Additional separation distance of 500 feet	10	6.50		3.50

- (A) The department will award points only for the single building, of the four listed above, closest to the proposed confinement feeding operation.
- (B) Minimum separation distance for land application of manure injected or incorporated on the same date as application: 0 feet.
- (C) Minimum separation distance for land application of manure broadcast on soil surface: 750 feet.
- (D) The additional separation distances must be in the construction permit application and made a condition in the approved construction permit.
- (E) "Licensed child care center" a facility licensed by the department of human services providing child care or preschool services for seven or more children, except when the facility is registered as a child care home.
- (F) "Registered child development homes" child care providers certify that they comply with rules adopted by the department of human services. This process is voluntary for providers caring for five or fewer children and mandatory for providers caring for six or more children.
- (G) A full listing of licensed and registered child care facilities is available at county offices of the Department of Human Services
- **31.** Additional separation distance, above minimum requirements (0 or 750 feet, see below), for land application of manure to closest public use area.

	Score	Air	Water	Community
Additional separation distance of 200 feet	5	2.00		3.00

- (A) "Public use area" a portion of land owned by the United States, the state, or a political subdivision with facilities which attract the public to congregate and remain in the area for significant periods of time. Facilities include, but are not limited to, picnic grounds, campgrounds, cemeteries, lodges, shelter houses, playground equipment, lakes as listed in Table 2 in 567--Chapter 65, and swimming beaches. It does not include a highway, road right-of-way, parking areas, recreational trails or other areas where the public passes through, but does not congregate or remain in the area for significant periods of time.
- (B) Minimum separation distance for land application of manure injected or incorporated on the same date as application: 0 feet.
- (C) Minimum separation distance for land application of manure broadcast on soil surface: 750 feet.
- (D) The additional separation distances must be in the construction permit application and made a condition in the approved construction permit.

- **32.** Additional separation distance, above minimum requirements (0 or 750 feet, see below), for the land application of manure to the closest:
 - Educational institution,
 - * Religious institution, or
 - * Commercial enterprise.

	Score	Air	Water	Community	
Additional separation distance of 200 feet	5	2.00		3.00	

- (A) Minimum separation distance for land application of manure broadcast on soil surface: 750 feet.
- (B) Minimum separation distance for land application of manure injected or incorporated on same date as application: 0 feet.
- (C) The additional separation distances must be in the construction permit application and made a condition in the approved construction permit.
- (D) "Educational institution" a building in which an organized course of study or training is offered to students enrolled in kindergarten through grade 12 and served by local school districts, accredited or approved nonpublic schools, area educational agencies, community colleges, institutions of higher education under the control of the state board of regents, and accredited independent colleges and universities.
- (E) "Religious institution" a building in which an active congregation is devoted to worship.
- (F) "Commercial enterprise" a building which is used as a part of a business that manufactures goods, delivers services, or sells goods or services, which is customarily and regularly used by the general public during the entire calendar year and which is connected to electric, water, and sewer systems. A commercial enterprise does not include a farm operation.
- **33.** Additional separation distance of 50 feet, above minimum requirements (0 or 200 feet, see below), for the land application of manure to the closest private drinking water well or public drinking water well OR well is properly closed under supervision of county health officials.

	Score	Air	Water	Community
Additional separation distance of 50 feet or well is properly closed	10		8.00	2.00

- (A) Minimum separation distance for land application of manure injected or incorporated on the same date as application or 50-foot vegetation buffer exists around well and manure is not applied to the buffer: 0 feet.
- (B) Minimum separation distance for land application of manure broadcast on soil surface: 200 feet.
- (C) If applicant chooses to close the well; the well closure must be incorporated into the construction permit application and made a condition in the approved construction permit.

34. Additional separation distance, above minimum requirements, for the land application of manure to the closest:

- * Agricultural drainage well,
- Known sinkhole,
- * Major water source, or
- * Water source

	Score	Air	Water	Community
Additional separation distance of 200 feet	5	0.50	2.50	2.00
Additional separation distance of 400 feet	10	1.00	5.00	4.00

- (A) "Agricultural drainage wells" include surface intakes, cisterns and wellheads of agricultural drainage wells.
- (B) "Major water source" a lake, reservoir, river or stream located within the territorial limits of the state, or any marginal river area adjacent to the state, which can support a floating vessel capable of carrying one or more persons during a total of a six-month period in one out of ten years, excluding periods of flooding. Major water sources in the state are listed in Tables 1 and 2 in 567--Chapter 65.
- (C) "Water source" a lake, river, reservoir, creek, stream, ditch, or other body of water or channel having definite banks and a bed with water flow, except lakes or ponds without an outlet to which only one landowner is riparian.
- (D) The additional separation distances must be in the construction permit application and made a condition in the approved construction permit.

35. Additional separation distance above minimum requirements, for the land application of manure, to the closest:

- * High quality (HQ) water,
- * High quality resource (HQR) water, or
- * Protected water area (PWA).

		Score	Air	Water	Community	
Additiona	I separation distance of 200 feet	5		3.75	1.25	
Additiona	I separation distance of 400 feet	10		7.50	2.50	

- (A) HQ waters are identified in 567--Chapter 61.
- (B) HQR waters are identified in 567--Chapter 61.
- (C) A listing of PWAs is available at:

http://www.iowadnr.gov/Recreation/CanoeingKayaking/StreamCare/ProtectedWaterAreas.aspx.

36. Demonstrated community support.

		Community	i -
Written approval of 100% of the property owners within a one mile radius 20		20.00	

37. Worker safety and protection plan is submitted with the construction permit application.

	Score	Air	Water	Community
Submission of worker safety and protection plan	10			10.00

- (A) The worker safety and protection plan must be in the construction permit application and made a condition in the approved construction permit.
- (B) The worker safety and protection plan and subsequent records must be kept on site with the manure management plan records.
- **38.** Applicant signs a waiver of confidentiality allowing public to view confidential manure management plan land application records

	Score	Air	Water	Community	
Manure management plan confidentiality waiver	5			5.00	
The waiver of confidentiality must be in the construction permit	applicatio	n and ma	ade a con	dition in the	

approved construction permit. The applicant may limit public inspection to reasonable times and places.

 Added economic value based on quality job development (number of full time equivalent (FTE) positions), and salary equal to or above lowa department of workforce development median (45-2093) -OR-

the proposed structure increases commercial property tax base in the county.

	Score	Air	Water	Community
Economic value to local community	10			10.00

The lowa Department of Workforce Development regional profiles are available at

http://www.iowaworkforce.org/centers/regionalsites.htm. Select the appropriate region and then select "Regional Profile."

40. Construction permit application contains an emergency action plan.

	Score	Air	Water	Community	
Emergency action plan	5		2.50	2.50	1

- (A) Iowa State University Extension publication PM 1859 lists the components of an emergency action plan. The emergency action plan submitted should parallel the components listed in the publication.
- (B) The posting and implementation of an emergency action plan must be in the construction permit application and made a condition in the approved construction permit.
- (C) The emergency action plan and subsequent records must be kept on site with the manure management plan records.

41. Construction permit application contains a closure plan.

	Score	Air	Water	Community
Closure Plan	5		2.50	2.50
	1	1		

- (A) The closure plan must be in the construction permit application and made a condition in the approved construction permit.
- (B) The closure plan must be kept on site with the manure management plan records.

42. Adoption and implementation of an environmental management system (EMS) recognized by the department.

	Score	Air	Water	Community
EMS	15	4.50	4.50	6.00

- (A) The EMS must be in the construction permit application and made a condition in the approved construction permit.
- (B) The EMS must be recognized by the department as an acceptable EMS for use with confinement operations.
- 43. Adoption and implementation of NRCS approved Comprehensive Nutrient Management Plan (CNMP).

	Score	Air	Water	Community	
CNMP	10	3.00	3.00	4.00	
The implementation and continuation of a CNMP must be in the construction permit application and					
made a condition in the approved construction permit.					

44. Groundwater monitoring wells installed near manure storage structure, and applicant agrees to provide data to the department.


	Score	Air	Water	Community
Groundwater monitoring	15		10.50	4.50

- (A) Monitoring well location, sampling and data submission must meet department requirements.
- (B) The design, operation and maintenance plan for the groundwater monitoring wells, and data transfer to the department, must be in the construction permit application and made a condition in the approved construction permit.

	Total Score	Air	Water	Community	
	880	213.50	271.00	404.50	
Score to pass	440	53.38	67.75	101.13	

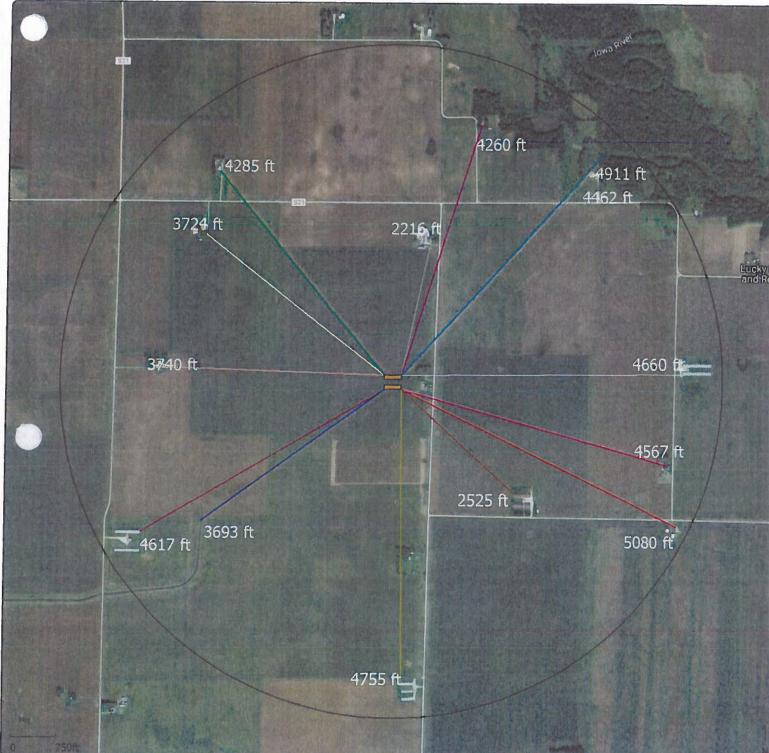
Schiller Site

Site Placement



Schiller Site

Site Placement



No Well within 100' No Public Use within 4001' No Wetlands within 4001' No HQ & Protected Water within 2000'

D²⁺⁻⁻ 8/5/21 S Site Harun County, IA Section 03, T89N, R22W

Grower : Schiller Site Farm : Site Placement Field : Distance



Site: Schiller Site

Date: 8/5/21

APPENDIX C MASTER MATRIX

Question	Score	Air	Water	Community		
1	25	16.25	0	8.75	4	
2	30	12	0	18		
3	30	12	0	18		
4	30	0	30	0	_	
5	30	9	0	21		
6	10	4	0	6		
7	0,70	0	Man O and	Real of Contains		
8	50	5	25	20		
9	0	0	0	0		
10	30	0	22.5	7.5		
	10.00	SE O ICH	6840174	CERTAIN O FOR AM		
12	30	27	0	3		
13	0	0	0	0	1	
14	0	0	0	0	4	
15	0	0	0	0		
16	30	9	18	3		
17	30	0	27	3		
<u>18</u> 19	0	0	0	0		
	<mark>20</mark> 30	0	0	20		
20		0	0	30		
21 22	0	0	PHI-DC - AN	State O House		
23	25		N/AC ASA	0		
23	10	0	0	25		
25	25	0	0	10		
25	30	12	12.5 12	12.5	Only for the order	Finite Real Part of the
27	61.0		Phillip North	6	Only for: "b,c, or d"	Only for: "a & e"
28	5 0	0.0	Patra Creatient	STANCE STAN		
29	0		0 1.1	2 - 0		
30	C C	0	ETaklo and	C		
3431 (1-461)	0	0	Residence and	0 10		
32	0	0	Elter O start	0		
33	0	0	10 P.A.	Carlo Oni Fala		
34	C	0	EN AO IN H	0 44 E		
35	0	0	0	0		
36	0	0	0	0		
37/10110	0		THE R. O. SHOW	07760 (O		
38	Par O. Para	Ser 0. 1915	815A () 2045	SHEP ONLINES		
39	0	0	0	0		
40.	SURAD PARTS	AT C TO A	ISINGO 20-91		STREET, SHARE	
Stat A Price	ALTE SAM	140 9 20	25	WINDLE BUNK		
A DESCRIPTION OF THE OWNER OWNER OF THE OWNER OWNER OF THE OWNER OW	PROFES	N 2 0 15 0	STAD HON	Pre-		
61.43 Want	Alf O SHIFT	STA O House	42510 Haza	SITELES O STATUD		
44	0	0	0	0		
Total	<u>470</u>	<u>106.25</u>	<u>149.5</u>	<u>214.25</u>		
	479	100.40	179.9	<u>217.29</u>		
tal to Pass	<u>440</u>	<u>53.38</u>	<u>67.75</u>	<u>101.13</u>		
quires: "Desig	gn, Operati	on, and Ma	itenance Pl	an"		

Design, Óperating, & Maintenance Plans & Supporting Documentation

SITE NAME – Schiller Site

Master Matrix #1

The swine facility is located an additional **341 feet**, above the required **1,875 feet**, away from the closest residence not owned by the owner of the confinement feeding operation, Hospital, Nursing Home, and Licensed or registered child care facility. Refer to site map. Credits of **25** pts have been counted in the Master Matrix for **Item 1**.

Master Matrix #2

The swine facility is located at least an additional **1501 feet**, above the required **2500 feet**, away from the closest Public Use Area; defined as a portion of land owned by the United States, the state, or a political subdivision with facilities which attract the public to congregate and remain in the area for significant periods of time. Refer to site map. Credits of **30** pts have been counted in the Master Matrix for **Item 2**.

Master Matrix #3

The swine facility is located at least an additional **1501 feet**, above the required **1,875 feet**, away from the closest Educational Institute, Religious Institution, or Commercial Enterprise. Refer to site map.

Credits of 30 pts have been counted in the Master Matrix for Item 3.

<u>Master Matrix #4</u>

The swine facility is located an additional **3193 feet**, above the required **500 feet**, away from the closest water source. Refer to site map.

Credits of 30 pts have been counted in the Master Matrix for Item 4.

Master Matrix #5

The swine facility is located **300 feet** or more from the closest thorough fare. Refer to site map.

Credits of 30 pts have been counted in the Master Matrix for Item 5.

<u>Master Matrix #6</u>

The swine facility is located an additional **500 feet**, above the required **2,500 feet**, away from the closest critical public area. Refer to site map.

Credits of 10 pts have been counted in the Master Matrix for Item 6.

Master Matrix #8

The swine facility is located an additional **3911 feet**, above the required **1,000 feet**, away from the closest Agricultural drainage well, known sinkhole, or major water source. Refer to site map.

Credits of 50 pts have been counted in the Master Matrix for Item 8.

Master Matrix #10

The swine facility is located at lease two times the minimum separation distance of **1000 feet**, from the closest high quality water, high quality resource water, or protected water areas. Refer to site map.

Credits of 30 pts have been counted in the Master Matrix for Item 10.

Master Matrix #12

Points: We are claiming 30 points because this Manure Storage Structure has a cover. Iowa Code states that "a formed manure storage structure directly beneath a floor where animals are housed in a confinement feeding operation is deemed to be covered." On this Site the building roof is the cover.

Design: The site will consist of 2 swine finishing buildings that have manure storage pits directly beneath the roof and floor where the pigs are housed, as required by DNR rules to be considered covered liquid manure storage. The roof has been designed and warranted using ribbed painted, or galvanized steel to withstand appropriate snow and wind loads for **Hardin** County, Iowa.

Operation: The roof is part of the Structure and has no moving parts, therefore it does not require an operating plan.

Maintenance: Each building's roof and floor will be maintained to provide coverage of the manure storage structure. Maintenance of this cover will be minimal since it consists of steel. This facility will have a caretaker on site and in the buildings daily, if there is evidence of storm damage, or any holes/water leaks, which would be evidence of a hole; if found, they will be immediately repaired with appropriate materials to achieve as-built condition.

Credits of 30 points have been counted in the Master Matrix for Item 12.

Master Matrix #16

Design: A structure consisting of a packed lime or concrete floor, steel roof, and wooden or concrete walls will be constructed to contain the mortality and composting materials. We will construct a primary bin with a minimum capacity of **2295** cubic feet based on ISU PM 1917 for a **5400** head **Grow** to finish site turning **2.5** groups per year, finishing **13,500** head of pigs per year. We will also be constructing a secondary bin with a minimum capacity of **2295** cubic feet, and potentially a third bin for storage of finished compost waiting for field application. As an example, a structure with dimensions of **40'** x **30'** x **5'** deep divided into two equal bins would have a total capacity of **6000** cubic feet (**131%** of requirement) satisfying the primary and secondary bin capacity requirements. The composting unit is located outside of wetlands and 100- year floodplain areas. It is also located at least 100 feet from all private wells, 200 feet from public wells, 50 feet from property lines, 500 feet from neighboring residences, and 100 feet from flowing or intermittent streams, lakes, or ponds.

Operation: The facility will be used for stockpiling and composting activities. All carcasses will be placed on a bed of 12" of composting material and then covered with 12" of composting material to allow proper decomposing. Dead animals will be placed in the composter within 24 hours of death. Following the primary heating cycle, the partially composted carcasses are removed from the primary bin and placed in a secondary bin. The mechanical action of moving the compost breaks up the pile, redistributes excess moisture, and introduces a new oxygen supply. The design of the

composting facility does not allow the release of leachate, preventing runoff or leaching of pollutants into surfaces or groundwater, controls flies, rodents and other vermin. The compost will not be removed from the composting unit until fully stabilized and all flesh, organs and soft tissue are fully decomposed. The optional third storage bin used for finished compost, shall be limited to 18 months and shall be applied to cropland or pastureland at rates consistent with the nitrogen use levels necessary to obtain optimum crop yields and shall be applied in a manner as to prevent runoff to surface waters of the state.

Maintenance: The facility will be inspected weekly for required maintenance, and kept up to "as built" standards. Credits of **30 pts** have been counted in the Master Matrix for **Item 16**.

Master Matrix # 17

Points: We are claiming 30 points because the manure storage structure is formed. The pit is "cast in place" reinforced concrete.

Design: The site will utilize an 8' deep cast in place reinforced concrete pit. The reinforced cast in place structure meets requirements of Chapter 65 for manure storage, the housing of swine, and the support of roof, slats and walls. Tables for steel grade, size and spacing are reviewed by a DNR engineer through the permitting process. Wall and floor thickness, concrete strength, backfill soil categories, and traffic patterns are also reviewed. There will be a wall poured over an approved footing and floor incorporating a water stop that prevents infiltration/exfiltration. Refer to the Construction Design Statement for specifics. The Construction Design Statement has been completed and signed by the building contractor and contains a Construction Certification stating that it was designed in accordance with DNR rules.

Operation: The Manure Storage Structure is static and has no moving parts. The pit will be cleaned and inspected before animals are placed in building looking for any defects, such as cracks or honeycombing, and if discovered will be repaired to industry standards. The facility will be operated as a below building concrete pit. There will be a Caretaker on site and in the buildings daily, and will visually monitor manure levels. In addition water usage meters are routinely monitored by the caretaker to insure the ample water supply to pigs, and will also be used to identify excessive usage or leaks. The concrete walls of the manure storage pit are designed for heavy equipment to be operated no less than 5 feet from the walls. The pump-out pits are designed to allow heavy equipment to be operated closer than 5 feet, and are constructed using stronger design specifications. Perimeter Tile are requirement of this CDS and every tile outlet will have a monitoring location consisting of either a monitoring port including a valve in case of leak, or an outlet to the surface.

Maintenance: Due to the concrete design and specifications for the formed structure, maintenance is expected to be minimal for this structure. As a requirement of the CDS all concrete will be cured to minimize shrinking and cracking. Approximately 12" of pit will be exposed above the soil surface. There will be a Caretaker on site and in the buildings daily, and will routinely looking for cracks in the walls. The building contractor will be notified if any cracking is discovered.

The Caretaker will make routine observations of the perimeter footing tile discharge point, or monitoring port for signs of contamination; such as manure odor, visual discoloration, excessive liquid in the tile during dry periods, and dead foliage. If contamination is observed, an immediate investigation will be conducted to locate the source and the problem will immediately be corrected. A groundwater and/or structural expert will direct the investigation, and the investigation will include closing the tile shutoff valve and taking water samples for visual and laboratory analysis.

Initial Settling of soils will be monitored and corrected to eliminate standing water next to the manure storage structure.

Credits of 30 pts have been counted in the Master Matrix for Item 17.

Master Matrix # 19

Design: The site will have a truck turnaround area at least 120 feet in diameter and adequately surfaced for traffic in inclement weather. The site will have a truck turnaround area allowing the trucks to pull in to the site completely off of the road and turn around.

Operation: The driveway will be operated to provide for safe entrance and exit to the property for delivery vehicles and not obstruct the public thoroughfare.

Maintenance: The driveway will be maintained to a level that will support regular truck traffic. The driveway will be constructed with a 2-3 inch base. Road rock gravel will be used as a road surface that will be monitored for the purposes of leveling, filling potholes, and adequate snow removal.

Credits of 20 pts have been counted in the Master Matrix for Item 19.

Master Matrix #20

The construction permit applicant has no history of Administrative Orders in the last five years at any site in which the applicant has any interest. Credits of **30** pts have been counted in the Master Matrix for Item 20.

Master Matrix # 23

The construction permit applicant, **Kyle Janes**, can lawfully claim the Family Farm Tax Exemption on the site where the confinement structure is being constructed. The owner, Kyle Janes, holds 100% ownership interest and also farms the contiguous farm ground. Credits of **25** pts have been counted in the Master Matrix for **Item 23**.

Master Matrix #24

The facility has a capacity of **2001 to 3000** animal units. Refer to Construction Permit Application, page 3.

Credits of 10 pts have been counted in the Master Matrix for Item 24.

Master Matrix #25

Design: The buildings on the site will utilize a wet/dry feeder, dry feeder with watering cups, or swinging nipples. Industry wide accepted data shows significant water savings from any of the three options as compared to a gate mounted watering nipple. Please

refer to the attached scientific article illustrating the water savings and benefits any of the three methods mentioned above.

Operation: Feeders, watering cups, or swinging nipples will be adjusted to reduce waste and optimize feed efficiency for the facility. The water savings result in reducing the gallons of water in the pit that later has to be hauled out onto farm fields.

Maintenance: The feeders, watering cups, or swinging nipples will be inspected on a regular basis and adjusted as needed. Water flow will be monitored and adjusted to control waste and excess manure volume.

Credits of 25 pts have been counted in the Master Matrix for item 25.

Master Matrix # 26 "e"

All manure will be injected or incorporated on the same date that it is applied. Credits of **30** pts have been counted in the Master Matrix for **Item 26e**.

Master Matrix #41

THIS CLOSURE PLAN MUST BE KEPT ON SITE WITH ALL OTHER MMP DOCUMENTS. Closure Plan as of 8/9/21. This plan has been written in accordance with NRCS Conservation Practice Standard "Closure of Waste Impoundments". The closure plan is based on NRCS Code #360. This also meets the standards and requirements, which are set forth by the Iowa DNR. The closure shall comply with all federal, State of Iowa, local, and tribal laws, rules and regulations that are in place at the time of the closure. Kyle Janes will notify the DNR Filed office of their intent to close the structures on this farm which consists of two 8' deep pit barns, subsequent to six (6) months of the structure being empty of livestock. Applicant will follow any closure rules that may be established at that time that is more stringent than this closure plan. Kyle Janes and the DNR will establish a time line of completion for the closure plan.

- 1. Manure should be well agitated to try to remove as much manure as possible. The effluent, solids and any sludge will have an analysis for both nitrogen and phosphorus. This analysis will be used in determining the amount of material to be applied on a per acre basis according to the Manure Management Plan.
- 2. Non-concrete construction material should be removed and disposed of following DNR guidelines.
- 3. Slats should be removed for pit cleaning. Slates can be broken and added back after the pit is clean and walls have been knocked in.
- 4. All solids left in concrete containment shall be removed and field applied using agronomic rates.
- 5. After concrete containment is cleaned, applicant shall contact the DNR Field Office for visual inspection if DNR so advises. If DNR determines containment is clean enough to no create environmental impact, applicant may proceed to the next step.
- 6. Floor of containment shall be broken up so as to not impound water. Sub drain tile may be removed. Containment walls will be broken up and pulled into pit area. Demolished building materials shall be placed on top of concrete if not disposed of in another way.
- 7. Materials are to be covered with soil to a settled depth of one foot, and the backfill be sufficiently mounded such that runoff will be diverted from the site after the backfill settles.

8. Measures shall be taken during the construction to minimize site erosion and pollution of downstream water resources. This may include such items as silt fences, hag able barriers, temporary vegetation, and mulching.

Credits of 5 pts have been taken for Item 41.

Composting Swine Mortalities in Iowa

Composting Gains Popularity

With more than 25 million hogs produced annually in lowa, cost effective mortality disposal alternatives that minimize risks to herd health and the environment are essential. Following the lead of the poultry industry, where composting has been used successfully for more than a decade, swine producers are finding that composting is a flexible and reasonably priced disposal method that can be used year round. Results of a statewide survey of lowa swine producers conducted by lowa State University and the lowa Pork Producers Association during March of 2001 show that about 12 percent of producers now rely exclusively on composting to dispose of their mortalities. An additional 6 percent of producers say they rely on composting as a backup disposal method when timely rendering service is not available.

Swine producers say they are attracted to composting for a variety of reasons. Composting allows them to manage mortalities promptly, as they occur. With properly designed composting facilities, there is no need to call for rendering service or to worry about options if the rendering truck can't make it that day. Composting also eliminates the need to wait for the ground to dry up or thaw out so that burial can be accomplished.

Composting facilities and equipment

Covered bins versus open windrows?

Composting in moderately sized roofed bins is the recommended method for Iowa's highly variable climate. Use of covered bins simplifies management of the composting operation and maximizes the potential for success regardless of weather conditions. Covered bin systems reduce the potential for seasonal odor problems caused by overly wet compost. Bins also minimize space requirements, improve heat retention during cold weather, and help to avoid problems with scavenging insects and animals. Bin systems need not be complicated or costly. Old corn cribs, open front livestock buildings, and other types of unused farm structures can often be converted for composting at a relatively low cost.

Though sometimes used for emergencies, composting in open piles or windrows is not recommended for day-today mortality management. Open systems are vulnerable to saturation during wet weather, which can lead to





Figure 1. Composting rapidly decomposes swine mortalities, producing a soil-like product that can be spread on cropland. (Photo by Tom Glanville, lowa State University.)

odor production and release of contaminated leachate. While these problems can be reduced to some extent by using extra cover material and turning the piles more frequently to break up wet spots, the material, labor, and management resources required to successfully operate open systems during adverse weather conditions will be higher than for bin composting systems.

Equipment

Most of the equipment used in swine mortality composting is commonly found on livestock farms. Machinery needs include a skid loader, or tractor with front-end loader, to load and unload composting bins or windrow; and a solid manure spreader to spread finished compost on cropland. A stainless steel composting thermometer with a three- or four-foot long stem is needed to check internal pile temperatures.

Cover material

The material used to cover the carcasses is an important part of the composting system. The ideal cover material retains heat, absorbs excess moisture, and provides a barrier that helps discourage insects and scavengers. Cover materials also must provide much of the carbon, which is essential to the microbes that decompose animal carcasses. Due to its excellent ability to retain heat and absorb excess moisture, sawdust is generally acknowledged as the best cover material. Unfortunately, sawdust and recycled wood products are in high demand for many other uses, making them increasingly hard to obtain and raising their prices substantially in recent years.



COLOUR OF STR

Alternative cover materials that are much easier to obtain include chopped cornstalks or straw. Since these tend to be less absorptive and have poorer insulating properties than sawdust, their use requires more care during cold or wet weather. Poultry litter, a mixture of sawdust and poultry manure produced during turkey and broiler production, has been used successfully for carcass composting in the poultry industry. Not only does litter have the desirable characteristics of sawdust, the bacteria and nitrogen added by the manure make this mixture more biologically active than sawdust alone. Bedding from swine hoop buildings also can be used as cover material. Since the quality of used bedding from hoop buildings varies considerably, care should be taken to avoid materials that are saturated with liquid or that contain high proportions of manure because these conditions can lead to slow decay and/or excessive odor production.



Figure 2. This low-cost bin composting system was constructed with used materials and is located inside a converted farm building. (photo by Kris-Kohl, Iowa State University)

Disposal area

Swine composting operations require cropland or pasture land for final disposal of the finished compost. The finished compost will contain some recognizable bones, particularly if large breeding animals or finishing hogs are composted, so locating the disposal area away from non-farm residences is recommended. If the composting operation is functioning properly, however, bones will be free of all soft tissues, and they will be dry, brittle, and of little or no attraction to scavenging animals or insects.

Producers frequently ask about the fertilizer value of their compost. Unfortunately, the nitrogen value of the compost is difficult to predict because it can vary considerably depending on the type and amount of cover material used. Sampling and testing the compost for nutrient content is the only reliable way to determine its fertilizer value.

Composting procedures

Mortality composting is begun by placing a 12-inch layer of cover material in the bottom of the bin. Decaying carcasses release excess moisture, so a thick absorptive base layer plays an important role in preventing release of excess liquid.

Carcasses placed in the composting bins should not touch each other and should be at least 9 to 12 inches from bin walls. Too many carcasses in one spot leads to localized wet spots and poor decay. Carcasses that are too close to the cool exterior side walls of the bin will decay slowly and are less likely to be exposed to the high temperatures necessary to kill disease-causing microorganisms. After a layer of carcasses has been placed in the bin, add 6 to 9 inches of cover material. Complete coverage is essential to avoid problems with insects, rodents, and scavengers. Daily layering of new carcasses and cover material continues until the bin is filled to a depth of about 5 feet. In some instances, it may help to segregate large and small carcasses in separate bins. This allows smaller carcasses to move through the treatment process quickly, minimizing the amount of bin space tied up in lengthy treatment cycles. To ensure continuous coverage throughout the composting cycle, it may be necessary to add cover material from time to time as material within the bins settles. This is particularly true when large carcasses are composted.

In a properly operating facility, new material added to bins reaches temperatures of 120 to150°F within 24 to 48 hours. Internal temperatures can be monitored with a long-stemmed (36- to 48-inch) composting thermometer. For an accurate picture of internal conditions, probe the bin at several locations. It is normal to find hot and cool spots within the same bin, so a single temperature measurement can be misleading. If a bin fails to heat up, too much or too little moisture is the most common cause. It may be necessary to unload the bin and mix in compost from an active (hot) bin to remedy the problem.

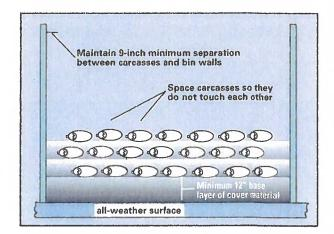


Figure 3. Animal carcasses should not touch each other, and should not be placed in the cool zone near composting bin walls.

After a bin is completely filled, it must undergo a primary heating cycle of 60 to 90 days. The length of the primary heating cycle will vary with the size of carcasses placed in the bin. For farrowing house and nursery losses, an initial heating cycle of as little as 30 days may be adequate. If the bin is filled with larger market-weight animals or breeding stock, primary heating cycles as long as 6 months may be necessary.

Following the primary heating cycle, the partially omposted carcasses are removed from the primary bin and placed in a secondary bin. The mechanical action of moving the compost breaks up the pile, redistributes excess moisture, and introduces a new oxygen supply. Once this takes place, a secondary heating cycle occurs, accompanied by further decomposition. By the end of a 60- to 90-day secondary heating cycle, even large carcasses of breeding stock are normally reduced to a few large bones that are free of soft tissues which cause odors or attract insects and predators.

Sizing and layout

Bin-type composting systems located under a roof are recommended for best year-round performance, optimal processing, and minimal problems with runoff and scavengers. Total bin volume for a swine mortality composting operation is based on average daily weight of animals to be composted. Typically, about 20 cubic feet of primary bin volume is recommended for each pound of average daily loss, with an equal amount of secondary bin space.



Figure 4. Checking internal temperatures with a composting thermometeris a quick way to determine if moisture and other conditions are suitable for rapid decay and pathogen reduction. (Photo by Tom Glanville, Iowa State University.)

Use Table 1 to estimate the amount of primary bin volume for your particular operation. Write in the annual number of pre-wean and nursery pig litters produced by your operation in the first two rows of column B. The annual number of pigs produced by your finishing operation, and the average breeding stock population, are entered in the bottom two rows of column C. Multiply the values in columns B and C by the composter volume factor in column D, and enter the result in column E. The sum of all the values in column E (entered in Total box) is the estimated total amount of primary composting volume needed for your operation. You will need an equal volume of secondary bin space.

(A) Phase of operation	(B) Litters per year	(C)* Number of animals	(D)** Volume factor	(E) Primary bin volume (cubic feet)
Pre-wean pigs	675 litters		X 0.41	= 277
Nursery pigs	675 litters		X 0.26	= 176
Finishing pigs		5,800 pigs	X 0.17	= 986
Breeding stock		300 sows	X 0.57	= 171
			Total	= 1610

* For finishing pigs, use <u>annual</u> number marketed. For breeding stock, use average year-round population.

** Volume factors based on 20 cubic feet of <u>primary</u> bin capacity per pound of average <u>daily</u> loss. Weight of mortalities is calculated assuming average mortality rates as follows: pre-ween mortality, 25 pigs/litter @ 3 lbs./pig, nursery mortality, 2 percent (assume 95 pigs/litter) @ 25 lb./pig, finishing mortality, 2 percent @ 150 lb./pig, and breeding stock mortality, 3 percent annually @ 350 lbs./animal. Example values shown in italics in columns B and C of Table 1 are for a 300-sow farrow-to-finish operation producing 675 litters per year, and marketing 5,800 finished pigs per year.

Approximate dimensions for each bin can be estimated following these steps:

- Step 1: Estimate minimum bin width. Side-to-side dimensions of at least twice the loader bucket width are recommended to provide sufficient maneuvering room. For a skid loader with a 4 ft. wide bucket, for example, bin widths of at least 8 ft. are suggested.
- Step 2: Select front-to-back bin dimension. One to two times the minimum bin width is suggested. For the 8 ft. wide bins in this example, a front-to-back dimension of 12 ft. is used.
- Step 3: Calculate individual bin volume: Multiply bin width (from step 1) by the front-to-back dimension (from step 2) to obtain bin floor area. Then multiply the floor area by the anticipated working depth to obtain the bin volume. Working depths of 5 ft. or less are recommended (bin walls should be about 1 ft. higher than the working depth). In this example the bin floor area is 8 ft. X 12 ft. = 96 square ft. Using a 5 ft. working depth, the individual bin volume is: 96 sq. ft. X 5 ft. = 480 cubic feet.
- Step 4: Estimate number of primary bins: To determine the number of primary bins needed, divide the estimated Total Primary Bin Volume (sum of values in column E of Table 1) by the Individual Bin Volume (step 3). If a fractional value is obtained, round UP to next whole number. For this example, dividing the total primary bin volume of 1610 cubic feet by the individual bin volume of 480 cubic feet yields a value of 3.35. Rounding this value UP, 4 primary bins are recommended.



Figure 5. This simple four-bin swine mortality composting unity includes space for dry storage of cover material behind the bins. (Photo by Palmer-Holden, Iowa State University.)

- Step 5: Estimate number of secondary bins: The number of secondary bins should equal the number of primary bins. In this case, 4 secondary bins are recommended.
- Step 6: Additional bins for cover material: If space to stockpile dry cover material is NOT available in adjacent buildings, construction of 2 or more additional bins for this purpose is recommended.
- Step 7: Select bin layout: Bin layout is usually dictated by the geometry of the available space. Linear and tandem layouts, like the floor plans shown in Figure 6, are most common. If bins will be located outdoors where they are not shielded from wind, the tandem layout is recommended to help retain heat during cold weather.

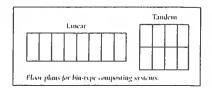


Figure 6. Typical floor plans for bin-type composting systems.

Frequently Asked Questions

- Q. My composting operation is very odorous, the decay is slow, and internal pile temperatures are low even during summer months. What can I do to improve this?
- A. Excessive odor production accompanied by low internal temperatures is typical of compost that is too wet. Excess water is normal in the immediate vicinity of the swine carcasses, but each carcass should be surrounded by sufficient amounts of cover material to absorb the liquid and prevent any from seeping out of the base or sides of the pile. Material in the outer envelope of the compost pile (a few inches beneath the outer surface) should feel slightly damp, but if squeezing a handful of the envelope material causes water to drip out, it is too wet. Excess moisture is usually caused by failure to protect the composting operation or cover material stockpiles from excess precipitation, or by using too little absorptive cover material over and around the animal carcasses.
- Q. My compost fails to heat up, even during warm weather. Excess moisture does NOT seem to be the problem. What else could cause this?
- A. Likely causes are use of cover material that is extremely dry, or too little nitrogen in the cover material. Animal carcasses release considerable

moisture into the cover material immediately surrounding them, but dry or extremely porous cover materials can draw moisture away from the carcasses or encourage excessive moisture evaporation. If so, the zone around the carcasses may become too dry for rapid bacterial decay and heat production. If this happens, do not add water directly to the top of the compost bin. This can saturate the pile, causing seepage, anaerobic conditions, and excessive odor. To increase the water content in a controlled way, add water to stockpiled cover material, and then mix the moistened cover material into the compost pile. If moisture content appears adequate, insufficient nitrogen in the cover material is a likely cause of low internal temperatures. To boost the nitrogen content, mix a small amount of manure into the cover material. Avoid adding large amounts of manure at one time as this can lead to odorous releases of ammonia.

- Q. I have trouble getting my compost bins to heat up during cold weather. What can I do to improve heat production and retention?
- A. If your composting operation works well in warm weather, but not during the winter, try increasing the size of your cover material stockpile or of your composting bins. Most cover materials produce small amounts of heat while stockpiled. Larger stockpiles help to retain this heat, providing warmer material with which to cover the carcasses that are added to the composting bin. It's also important to use composting bins that are large enough to retain heat during cold weather. Small bins contain insufficient amounts of biodegradable material to produce and retain heat during cold, windy weather. It's also important to not let carcasses freeze before putting them into the compost bin. Frozen carcasses require tremendous amounts of heat for thawing before decomposition can begin.
- Q. How can I tell if a material will make a good cover material for carcass composting?
- A. Stockpile some of the potential cover material and use your composting thermometer to monitor internal temperatures. Good cover materials have sufficient moisture, porosity, and nutrient content to promote self-heating. Avoid cover materials that show little potential for self-heating.
- Q. Can I reuse finished compost as cover material to compost subsequent mortalities?
- A. Yes, if the moisture content of the finished compost is acceptable (neither too wet nor too dry), limited reuse is possible. Continuous reuse may ultimately

lead to a nutrient imbalance that reduces biological activity.

- Q. My swine composting operation is working great and I would like to make some extra money by composting pigs from neighboring farms. Are there any limits on the size of on-farm composting operations or other regulations that I need to know about?
- A. Composting dead animals that do not originate on the same farm where the composting facility is located requires a permit from the Iowa Department of Natural Resources (IDNR). Contact IDNR for further information about permits and operating requirements for commercial composting facilities.

lowa's animal mortality composting regulations

Administrative rules of the IDNR state that on-farm composting of dead animals generated on the same farm as the composting facility is exempt from having a permit if the following operating requirements are met:

- Dead animals are incorporated into the composting process within 24 hours of death and covered with sufficient animal manure, animal bedding, crop residues, or clean wood waste (free of coatings and preservatives) necessary as bulking agents and to prevent access by domestic or wild animals.
- Composting is done in a manner that prevents formation and release of runoff and leachate and controls odors, flies, rodents, and other vermin.
- Dead animals are not removed from composting until all flesh, internal organs, and other soft tissue are fully decomposed.
- Storage of finished compost shall be limited to 18 months and shall be applied to cropland or pasture land at rates consistent with the nitrogen use levels necessary to obtain optimum crop yields and shall be applied in a manner as to prevent runoff to surface waters of the state.
- Application of compost to other lands shall require prior approval by IDNR.
- Composting must be done on an all-weather surface of compacted soil, compacted granular aggregates, asphalt, concrete or similar relatively impermeable material that will permit accessibility during periods of inclement weather and prevent contamination of surface and groundwater.

- If composting is done in a permanent structure, composter construction shall utilize weather and rot-resistant materials capable of supporting composting operations without damage. (Although not mandatory, a roof over the composting facility is recommended to prevent excess moisture accumulation that can lead to production of undesirable odors and leachate.)
- Composting must be done outside of wetlands or the 100-year flood plain and at least 100 feet from private wells, 200 feet from public wells, 50 feet from property lines, 500 feet from inhabited residences, and 100 feet from flowing or intermittent streams, lakes, or ponds.

More information

For additional information visit Iowa State University's award winning swine mortality composting web site on the Internet at: www.abe.iastate.edu/pigsgone/

Written by Tom Glanville, Ph.D, Department of Agricultural & Biosystems Engineering, Iowa State University, Ames, Iowa.

Special thanks to Jay Harmon, Ph.D., Department of Agricultural & Biosystems Engineering, Iowa State University, and Ubbo Agena, Iowa Department of Natural Resources, for their technical review of this publication.

This publication was made possible, in part, through a research and demonstration grant from the Leopold Center for Sustainable Agriculture, Iowa State University, and by support from Iowa State University Extension.

... and justice for all

The U.S. Department of Agriculture (USDA) prohibits discrimination in all its programs and activities on the basis of race, color, national origin, gender, religion, age, disability, political beliefs, sexual orientation, and marital or family status. (Not all prohibited bases apply to all programs.) Many materials can be made available in alternative formats for ADA clients. To file a complaint of discrimination, write USDA, Office of Civil Rights, Room 326-W, Whitten Building, 14th and Independence Avenue, SW, Washington, DC 20250-9410 or call 202-720-5964.Issued in furtherance of Cooperative Extension work, Acts of May 8 and June 30, 1914, in cooperation with the U.S. Department of Agriculture. Jack M. Payne, director, Cooperative Extension Service, Iowa State University of Science and Technology, Ames, Iowa.



IOWA STATE UNIVERSITY University Extension

LEGTOLD CENTER

Original research

Impact of feeders and drinker devices on pig performance, water use, and manure volume

Michael C. Brumm, MS, PhD; James M. Dahlquist, MS; Jill M. Heemstra, MS

Summary

Objective: To determine the impact of feeder and drinker designs on pig performance, water use, and manure volume.

Methods: Experiment One compared a wet/dry feeder to a dry feeder with wall-mounted nipple drinker. Experiment Two compared a swinging nipple drinker to a gate-mounted nipple, and Experiment Three compared a bowl drinker to the swinging drinker of Experiment Two. In all experiments, pigs were housed in pens of 20–24 pigs per pen in partially slatted, mechanically ventilated facilities.

Results: In Experiment One, water disappearance (L per pig per day) was 4.49 for the wet/dry feeder versus 6.06 for the dry feeder plus nipple drinker. In Experiment Two, water disappearance was 4.90 L per pig per day for the swinging drinker versus 5.50 for the gate-mounted drinker. In Experiment Three, water disappearance was 3.78 for the bowl versus 5.01 for the swinging drinker. Summer manure production in Experiment One was 4.96 L per pig per day for the wet-dry feeder versus 7.02 for the nipple drinker. Winter manure production was 3.96 L per pig per day for the swinging drinker versus 4.59 for the nipple drinker in Experiment Two.

Implications: These results document the wide range in water use and manure volume associated with feeder and drinker devices installed in swine facilities. They also suggest lower amounts of total water use and manure volume than those currently cited in the literature or used by regulatory officials.

For the overall experiment, pigs on wet/dry feeders used 1 kg of water less per kg of feed than did pigs on the conventional system.

The overall W:F ratio was lowest for the wet/dry feeder (1.78; Experiment One) and similar to the bowl drinker (1.89; Experiment Three).

In observations consistent with ours in Experiment One, Maton and Daelemans14 concluded that all wet feeders included in their experiments reduced water spillage so that water consumption was only 70%–80% of that observed from conventional feeders and nipple drinkers. In addition, slurry (manure) volume was reduced by 20%–30% in their study.

		ent One Imer)	Experim	ent Two
	Dry	Wet/dry	Swing	Nipple
Per pig p	er day			
Volume	7.02 L (1.85 gal)	4.96 L (1.31 gal)	3.96 L (1.05 gal)	4.59 L (1.21 gal)
Mass*	7.0 kg (15.4 lb)	4.9 kg (10.8 lb)	3.9 kg (8.6 lb)	4.5 kg (9.9 lb)
Per 1000	kg bodyw	eight		
Mass	109 kg (240 lb)	76 kg (167 lb)	61 kg (134 lb)	70 kg (154 lb)

References - refereed

1. Thulin AJ, Brumm MC. Water: The forgotten nutrient. In: Miller ER, Ullrey DE, Lewis AJ, Eds. *Swine Nutrition*. Boston, Massachusetts: Butterworth-Heineman. 1991;315–324.

 NRC. Nutrient Requirements of Swine (9th Ed.) National Academy Press, Washington, DC. 1988
 NRC. Nutrient Requirements of Swine (10th Ed.) National Academy Press, Washington, DC. 1998.
 Brumm MC, Sutton AL, Jones DD. Effect of season and pig size on swine waste production. *Trans* ASAE. 1980;23:165–168.

10. Patterson DC. A comparison of offering meal from a self-feed hopper having built-in watering with some conventional systems of offering meal and pellets to finishing pigs. *Anim Feed Sci Tech.* 1989;26:261–270.

11. Patterson DC. A comparison of offering meal and pellets to finishing pigs from self-feed hoppers with and without built-in watering. *Anim Feed Sci Tech.* 1991;34:29–36.

12. Walker N. A comparison of single- and multispace feeders for growing pigs fed non-pelleted diets ad libitum. *Anim Feed Sci Tech.* 1990;30:169–173.

13. Young RJ, Lawrence AB. Feeding behaviour of pigs in groups monitored by a computerized feeding system. *Anim Prod.* 1994;58:145–152.

14. Maton A, Daelemans J. Third comparative study viz. the circular wet-feeder versus the dry-feed hopper for ad libitum feeding and general conclusions concerning wet feeding versus dry feeding of finishing pigs. Landbouwtijdschrift-Revue de l Agriculture

1992;45(3):531-539.

 Miyawaki K, Hoshina K, Itoh S. Effects of feed and water mixture for finishing pigs on eating speed and feed intake. Jpn J Swine Sci. 1997;34:1-8.
 Miyawaki K, Itoh S, Hoshina K. Effects of wet/ dry feeding for finishing pigs on eating behavior and frequency of trough use. Jpn J Swine Sci. 1996;33:88-96.

17. Miyawaki K, Itoh S, Hoshina K. Water requirement and water-saving effect in finishing pigs fed with wet/dry feeders. *Jpn J Swine Sci.* 1994;31:35– 42.

18. Crumby TR. Design requirements of liquid feeding systems for pigs: A review. *J Agric Eng Res.* 1986;34:153–172.

19. Mount LE, Holmes CW, Close WH, Morrison SR, Start IB. A note on the consumption of water by the growing pig at several environmental temperatures and levels of feeding. *Anim Prod.*

1971;13:561-563.

 Brumm MC, Sutton AL, Mayrose VB, Nye JC, Jones HW. Effect of arsanilic acid in swine diets on fresh waste production, composition and anaerobic decomposition. J Anim Sci. 1977; 44:521-531.
 Brumm MC. The Effect of Dietary Copper Sulfate and Arsonic Acids on Swine Waste Production and Anaerobic Waste Decomposition. PhD Thesis, West Lafayette, Indiana:Purdue University. 1978.

References - nonrefereed

2. Reese DE, Thaler RC, Brumm MC, Hamilton CR, Lewis AJ, Libal GW, Miller PS. Nebraska and South Dakota Swine Nutrition Guide. Univ. of Nebraska, Lincoln. Nebraska Coop. Ext. 1995;EC95-273

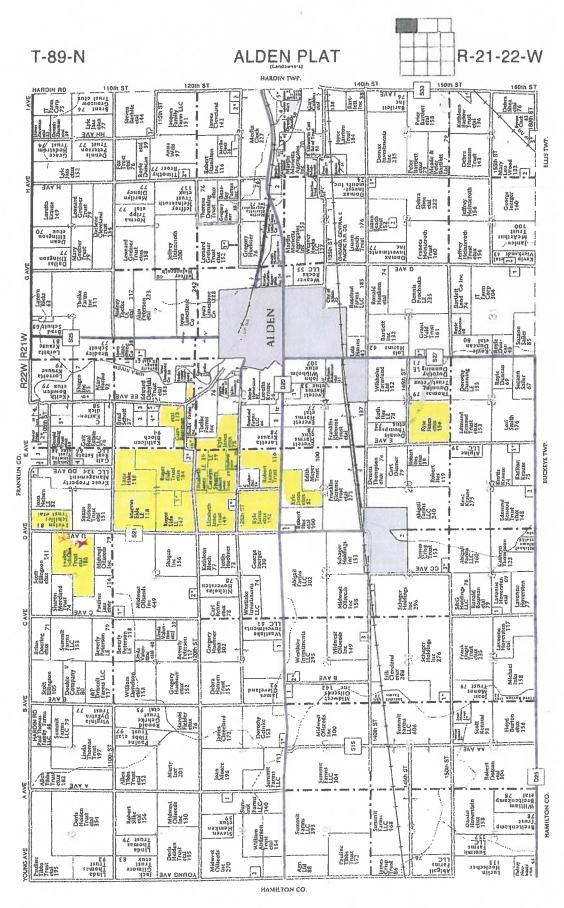
 Melvin SW, Humenik FJ, White RK. Swine Waste Management Alternatives. PIH-67. Coop Ext Service, West Lafayette, Indiana:Purdue University. 1979.

7. MWPS-8 Swine Housing and Equipment Handbook. Midwest Plan Service. Iowa State University, Ames, Iowa. 1983.

8. American Society of Agricultural Engineers (ASAE). ASAE D384.1 DEC 93. Manure production and characteristics. In: *ASAE Standards*. American Society of Agriculture Engineers, St. Joseph, Michigan. 1995;546–548

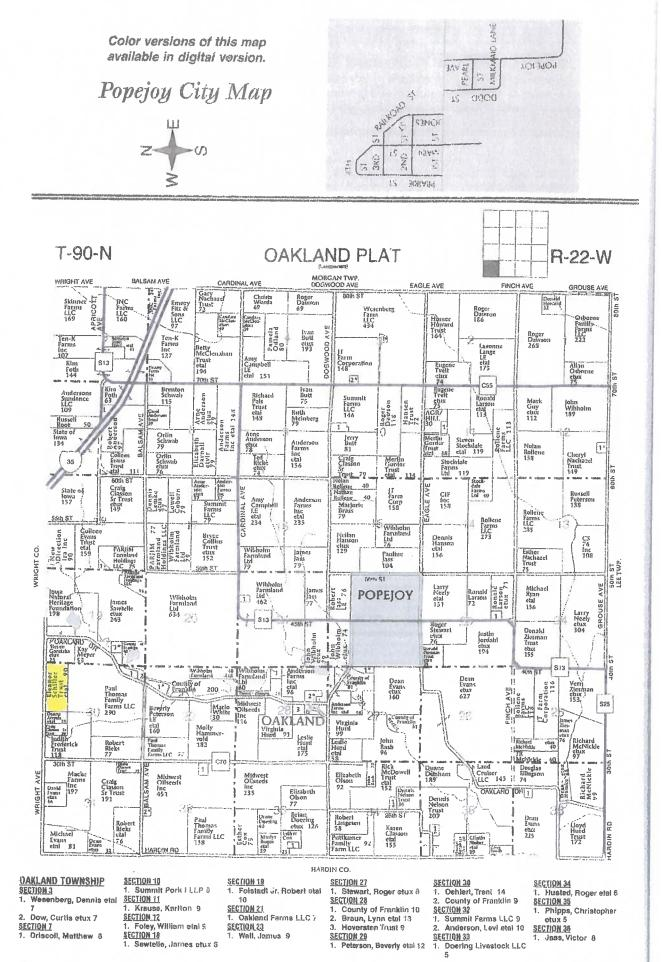
9. National Pork Producers Council. *Procedures to Evaluate Market Hogs* (3rd Ed.) Des Moines, Iowa: National Pork Producers Council. 1991.

20. Nebraska DEQ. Form WP-42 (6/96), Confined Feeding or Dairy Barn Applications for Permit to Construct and Operate a Livestock Waste Control Facility. Nebraska Dept of Environmental Quality, Lincoln. 1996.



SEE PAGE 68 FOR ADDITIONAL NAMES NOT LISTED ON MAPS.

DE LU



@ Farm & Home Publishers, Ltd.

28

FRANKLIN CO., IA



Manure Management Plan Form

Animal Feeding Operation Information

Page 1

instructions: Complete this form for your animal feeding operation. Footnotes are provided on page 4.

The information within this form, and the attachments, describes my animal feeding operation, my manure storage and handling system, and my planned manure management system. I (we) will manage the manure, and the nutrients it contains, as described within this manure management plan (MMP) and any revisions of the plan, individual field information, and field summary sheet, and in accordance with current rules and regulations. Deviations permitted by Iowa law will be documented and maintained in my records.

ame of operation: Schill	ler Site				Facili	ty ID No.	N/A
cation of the operation:	1056	57 D Ave		_			
		(911 address)					
	Alder	n		IA		50006	5
		(Town)		(State)		(Zip)	
$\frac{NE}{(1/4 \ 1/4)} \ 1/4 \ of the \frac{SE}{(1/4)}$	_1/4 of Sec	3 T 89 R 22 (Section) (Tier & Range)		Alde	n wnship Name)		Hardin (County)
vner and contacts of the				(10			(county)
Owner Kyle Janes					Phone	e 515-859-7664	
Address 14987 120th St,	Alden, IA, 5	0006				<u> </u>	
E-mail address (optional)					Cell	phone (optional)	
Combo at a surrow life wee							
Contact person (if different t					Phone	641-648-7300	
Address 620 Country Clu			_				
E-mail address (optional)	ккгаиse@pi	nnacielowa.com			, cen	phone (optional)	
E-mail address (optional)	ккгаизе@рі	nnacielowa.com			. cen	priorie (optional)	· · · · · · · · · · · · · · · · · · ·
E-mail address (optional) Contract company (if applical							
Contract company (if applicat Address s manure management	plan is for:	(check one)			Phone		
Contract company (if applicat Address s manure management existing operation, not expandin instruction and Expansion	plan is for: ng n Dates:		date c and a	_existing of initia II expar	Phone g operation, new l construction nsions	w owner <u>x</u>	
Contract company (if applicat Address s manure management existing operation, not expandin nstruction and Expansion	plan is for: ng n Dates:	(check one) existing operation, expanding	date c and a	_existing of initia II expar	Phone g operation, new l construction nsions	w owner <u>x</u>	
Contract company (if applical Address s manure management existing operation, not expandin nstruction and Expansion Table 1. Information at	plan is for: ng n Dates: pout livesto 2 Max # of animals	(check one) existing operation, expanding ock production and manur 3	_date ofand al e man 4	existing of initia Il expar agem 5	Phone g operation, new l construction nsions ent system 6	w owner <u>x</u>	new operation 8 Annual Manue
Contract company (if applicat Address s manure management existing operation, not expandin instruction and Expansion Table 1. Information at 1 Animal type/ Production	plan is for: ng n Dates: pout livesto 2 Max # of animals	(check one) existing operation, expanding eck production and manur	_date ofand al e man 4	existing of initia Il expar agem 5	Phone g operation, new l construction nsions ent system 6	w owner <u>x</u>	new operation 8 Annual Manue Produced ^e
Contract company (if applicat Address s manure management existing operation, not expandin nstruction and Expansion Table 1. Information at 1 Animal type/ Production phase [®]	plan is for: ng n Dates: pout livesto 2 Max # of animals confined	(check one) existing operation, expanding ock production and manur 3 Manure Storage Structure ^b	_date of _and al e man 4 4	existing of initia ll expar agem 5 P ₂ O ₅ ¢	Phone g operation, new l construction hsions ent system 6 gal/space/dy ^d	w owner <u>x</u> 7 Days/yr Facility occupied	new operation 8 Annual Manu Produced ^e 1,773,900
Contract company (if applicat Address s manure management existing operation, not expandin nstruction and Expansion Table 1. Information at 1 Animal type/ Production phase ^a Grow/ finish (wet/ dry)	plan is for: ng n Dates: pout livesto 2 Max # of animals confined	(check one) existing operation, expanding ock production and manur 3 Manure Storage Structure ^b	date of and all all all all all all all all all al	existing of initia ll expar agem 5 P ₂ O ₅ ^c 40	Phone g operation, new l construction isions ent system 6 gal/space/dy ^d 0.9	w owner <u>x</u> 7 Days/yr Facility occupied	new operation 8 Annual Manu Produced ^e
Contract company (if applicat Address s manure management existing operation, not expandin nstruction and Expansion Table 1. Information at 1 Animal type/ Production phase ^a Grow/ finish (wet/ dry) Select production phase	plan is for: ng n Dates: pout livesto 2 Max # of animals confined	(check one) existing operation, expanding ock production and manur 3 Manure Storage Structure ^b	date of and all all all all all all all all all al	existing of initia Il expar agem 5 P ₂ O ₅ ^c 40 0	Phone g operation, new d construction nsions ent system 6 gal/space/dy ^d 0.9 0.0	w owner <u>x</u> 7 Days/yr Facility occupied	New operation 8 Annual Manue Produced ^e 1,773,900 000



Manure Management Plan Form

Determining Maximum Allowable Manure Application Rates

instructions: Complete a worksheet for each unique combination of the following factors (crop rotation, optimum crop yield, manure nutrient concentration, remaining crop N need, method of application) that occurs at this operation. Complete form by filling in blanks, yellow-colored cells, and drop down menus. Gray shaded cells will calculate automatically. Footnotes are given on pages 4, 5 and 6.

Management Identification (Mgt ID)^f

Corn-Corn			(A)
(identify this applicatio	n scenario by	letter)	

Method to determine optimum crop yield^g USDA FSA proven yields

Timing

¥

Timing of application Spring/Fall

Page 2

0.98

Method of application Knifed in or soil injection of liquid manure

If spray irrigation is used, identify method ⁱ

Table 2. Manure nutrient concentration

Manure Nutrient	Conte	nt (lbs/100	Ogal or	· lbs/ton) ^j	
Total N	58		P ₂ O ₅	40	
%TN Available 1st year ^k	90%	2nd year	0%	3rd year	0%
Available N 1st year ^l	51.2	2nd year ^m	0.0	3rd year ⁿ	0.0

Table 3. Crop usage rates ^o	Table	3. Crop	usage	rates°
--	-------	---------	-------	--------

Application loss factor

lb/bu or lb/ton	N	P ₂ O ₅
Corn	1.2 👻	0.32
Soybean	3.8	0.72
Alfalfa	50	13
Other crop 👻	0	0

*Use blank space above to add crop not listed.

Table 4. Calculations for rate based on nitrogen (always required)

24	Applying Manure For (crop to be grown) ^p	-	Corn 💌	Corn 🔫	Corn 💌	Corn 🔻
2	Optimum Crop Yield ^g	bu or ton/acre	219	219	219	219
3	P_2O_5 removed with crop by harvest ^q	lb/acre	70.1	70.1	70.1	70.1
4	Crop N utilization ^r	lb/acre	263	263	263	263
5 a	Legume N credit ^s	lb/acre	0.00	0	0	0
5b	Commercial N planned ^t	lb/acre	0	0	0	0
5c	Manure N carryover credit "	lb/acre	0	0.0	0.0	0.0
6	Remaining crop N need ^v	lb/acre	263	263	263	263
	Manure rate to supply remaining N w	gal/acre	5137	5137	5137	5137
8	P_2O_5 applied with N-based rate ^x	lb/acre	205	205	205	205

Table 5. Calculations for rate based on phosphorus (fill out only if P-based rates are planned)

9	Commercial P ₂ O ₅ planned ^y	lb/acre	0	0	0	0
10	Manure rate to supply P removal ²	gal/acre	1752	1752	1752	1752
11	Manure rate for P based plan ^{aa}	gal/acre	1752	1752	1752	1752
12	Manure N applied with P-based plan ^{bb}	lb/acree	90	90	90	90

Table 6. Application rates that will be carried over to page 3

13	Planned manure application rate ^{cc}	gal/acre	5137	5137	5137	5137

When applicable, manure application rates must be based on the P index value as follows:


(0-2) N-based manure management.

.-5) N-based manure management but P application rate cannot exceed two times the P removal rate of the crop schedule.

(>5-15) No manure application until practices are adopted to reduce P index to 5 or below. .

(>15) No manure application.

42892203P4000



Grower : Janes

Farm : Fields

Fiold: 42892203P4000

Latitude : 42.54757620

Longitude : -93.42961001



Feature ID Total Acres(177.8 ac)

42892211P3000 - Eide West



Grower : Janes

Farm : Fields

Field : 42892211P3000 - Eide West


Latitude: 42.52987192

Longitude : -93.42050394



Feature ID Total Acres(141.3 ac)

42892211P4000 - Home



Grower : Janes

Farm : Fields

Finid: 42892211P4000 - Home


Latitude: 42.53194646

Longitude : -93.41069013



Feature ID Total Acres(172.7 ac)

42892213P2500 - Dorothy's



Grower : Janes

Farm : Fields

Field: 42892213P2500 - Dorothy's


Latitude : 42.52291112

Longitude : -93.40077508



Feature ID Total Acres(78.9 ac)

42892214P3000 - McCord North



Grower : Janes

Farm : Fields

Field: 42892214P3000 - McCord North

L. .de: 42.51601901

Longitude : -93.42044454



Feature ID Total Acres(154.0 ac)

42892214P4000 - Tjada Highway



Grower : Janes

Farm : Fields

Field: 42892214P4000 - Tjada Highway

L ,de: 42.51509210

Longitude : -93.40562291



Feature ID Total Acres(116.7 ac)

42892223P2600 - McCord South



Grower : Janes

Farm : Fields

Field: 42892223P2600 - McCord South

L. de: 42.51030524

Longitude : -93.41290741



Feature ID Total Acres(79.5 ac)

42892225P3000 - Combellick



Grower : Janes

Farm : Fields

Field: 42892225P3000 - Combellick

Lautude: 42.48549815

Longitude : -93.40022649



Feature ID Total Acres(159.9 ac)



Manure Management Plan Form

Determining Maximum Allowable Manure Application Rates

Instructions: Complete a worksheet for each unique combination of the following factors (crop rotation, optimum crop yield, manure nutrient concentration, remaining crop N need, method of application) that occurs at this operation. Complete form by filling in blanks, yellow-colored cells, and drop down menus. Gray shaded cells will calculate automatically. Footnotes are given on pages 4, 5 and 6.

Management Identification (Mgt ID)^f

(identify this application scenario by letter)

Method to determine optimum crop yield^g USDA FSA proven yields

▼ Timing of

Timing of application Spring/Fall

0.98

Page 2

Method of application Knifed in or soil injection of liquid manure

If spray irrigation is used, identify method ¹

Table 2. Manure nutrient concentration

Manure Nutrient	Nutrient Content (Ibs/1000gal or Ibs/ton) ^j Total N 58 P2O5 40 1st year ^k 90% 2nd year 0% 3rd year 0% 1st year ^l 51.2 2nd year ^m 0.0 3rd year ⁿ 0.0					
Total N	58		P ₂ O ₅	40		
%TN Available 1st year ^k	90%	2nd year	0%	3rd year	0%	
Available N 1st year ⁱ	51.2	2nd year ^m	0.0	3rd year ⁿ	0.0	

Table 3. Crop usage rates^o

Application loss factor

lb/bu or lb/ton	N	P205	
Corn	1.2	-	0.32
Soybean	3.8		0.72
Alfalfa	50		13
Other crop 👻	0		0

*Use blank space above to add crop not listed.

Table 4. Calculations for rate based on nitrogen (always required)

	Applying Manure For (crop to be grown) ^p		Corn	Corn 👻	Soybean 💌	Corn 🗸		
<u>2</u>	Optimum Crop Yield ^g	bu or ton/acre	219	219	63	219		
3	P ₂ O ₅ removed with crop by harvest ^q	lb/acre	70.1	70.1	45.4	70.1		
4	Crop N utilization ^r	lb/acre	263	263	239	263		
5 a	Legume N credit ^s	lb/acre	50.00	0	0	50		
5b	Commercial N planned ^t	lb/acre	0	0	0	0		
5c	Manure N carryover credit ^u	lb/acre	0	0.0	0.0	0.0		
6	Remaining crop N need ^v	lb/acre	213	263	239	213		
7	Manure rate to supply remaining N ^w	gal/acre	4160	5137	4680	4160		
8	P ₂ O ₅ applied with N-based rate [×]	lb/acre	166	205	187	166		

Table 5. Calculations for rate based on phosphorus (fill out only if P-based rates are planned)

9	Commercial P ₂ O ₅ planned ^y	lb/acre	0	0	0	0
10	Manure rate to supply P removal ^z	gal/acre	1752	1752	1134	1752
11	Manure rate for P based plan ^{aa}	gal/acre	1752	2886	0	1752
12	Manure N applied with P-based plan ^{bb}	lb/acree	90	148	0	90

Table 6. Application rates that will be carried over to page 3

	13 Planned manure application rate ^{cc}	gal/acre	4160	5137	0	4160
--	---	----------	------	------	---	------

When applicable, manure application rates must be based on the P index value as follows:

(^-2) N-based manure management.

-5) N-based manure management but P application rate cannot exceed two times the P removal rate of the crop schedule.

(>5-15) No manure application until practices are adopted to reduce P index to 5 or below.

(>15) No manure application.

42892202P2500



Grower : Janes

Farm : Fields

Finid: 42892202P2500

Latitude: 42.55097736

Longitude : -93.41977858



Feature ID Total Acres(81.7 ac)

42892211P7000 - Home/Faye's



Grower : Janes

Farm : Fields

Field : 42892211P7000 - Home/Faye's

La...ude: 42.53695986

Longitude : -93.41996772



Feature ID Total Acres(262.0 ac)

42892212P3000 - Bessman



Grower : Janes

Farm : Fields

Field: 42892212P3000 - Bessman

Latitude: 42.53183519

Longitude : -93.40102808



Feature ID Total Acres(93.1 ac)

42892212P4800 - Bessman



Grower : Janes

Farm : Fields

Field: 42892212P4800 - Bessman

Latitude : 42.52941542

Longitude : -93.38909877



Feature ID Total Acres(13.1 ac)

42892214P7000 - Bob's



Grower : Janes

Farm : Fields

Finid: 42892214P7000 - Bob's

Latitude: 42.52375333

Longitude : -93.42021826



Feature ID Total Acres(306.5 ac)



Manure Management Plan Form

Determining Maximum Allowable Manure Application Rates

instructions: Complete a worksheet for each unique combination of the following factors (crop rotation, optimum crop yield, manure nutrient concentration, remaining crop N need, method of application) that occurs at this operation. Complete form by filling in blanks, yellow-colored cells, and drop down menus. Gray shaded cells will calculate automatically. Footnotes are given on pages 4, 5 and 6.

Management Identification (Mgt ID)^f

Corn-Corn N-Rate Franklin (C)

(identify this application scenario by letter)

Method to determine optimum crop yield^g USDA FSA proven yields

Timing of

-

Timing of application Spring/Fall

Page 2

0.98

Method of application Knifed in or soil injection of liquid manure

If spray irrigation is used, identify method ¹

Table 2. Manure nutrient concentration

Manure Nutrient	Conte	Content (lbs/1000gal or lbs/ton) ⁱ											
Total N	58		P ₂ O ₅	40									
%TN Available 1st year ^k	90%	2nd year	0%	3rd year	0%								
Available N 1st year	51.2	2nd year ^m	0.0	3rd year ⁿ	0.0								

Table 3. Crop usage rates^o

Application loss factor

lb/bu or lb/ton	N	P ₂ O ₅
Corn	1.2 👻	0.32
Soybean	3.8	0.72
Alfalfa	50	13
Other crop 👻	0	0

*Use blank space above to add crop not listed.

Table 4. Calculations for rate based on nitrogen (always required)

1	Applying Manure For (crop to be grown) ^p		Corn	-	Corn 👻	Corn 🔻	Corn 👻		
2	Optimum Crop Yield ⁸	bu or ton/acre	220		220	220	220		
3	P ₂ O ₅ removed with crop by harvest ^q	lb/acre	70.4		70.4	70.4	70.4		
4	Crop N utilization ^r	lb/acre	264		264	264	264		
5a	Legume N credit ^s	lb/acre	0.00		0	0	0		
5b	Commercial N planned ^t	lb/acre	0		0	0	0		
5c	Manure N carryover credit ^u	lb/acre	0	0 0.0			0.0		
6	Remaining crop N need ^v	lb/acre	264		264	264	264		
7	Manure rate to supply remaining N ^w	gal/acre	5161		5161	5161	5161		
8	P ₂ O ₅ applied with N-based rate ^x	lb/acre	206		206	206	206		

Table 5. Calculations for rate based on phosphorus (fill out only if P-based rates are planned)

9	Commercial P ₂ O ₅ planned ^y	lb/acre	0	0	0	0
10	Manure rate to supply P removal ²	gal/acre	1760	1760	1760	1760
11	Manure rate for P based plan ^{aa}	gal/acre	1760	1760	1760	1760
12	Manure N applied with P-based plan ^{bb}	lb/acree	90	90	90	90

Table 6. Application rates that will be carried over to page 3

13 Planned manure application rate ^{cc}	gal/acre	5161	5161	5161	5161

When applicable, manure application rates must be based on the P index value as follows:

(^-2) N-based manure management.

-5) N-based manure management but P application rate cannot exceed two times the P removal rate of the crop schedule.

(>5-15) No manure application until practices are adopted to reduce P index to 5 or below.

(>15) No manure application.

35902230P2500



Grower : Janes

Farm : Fields 2

Find: 35902230P2500

Latitude: 42.57964120

Longitude : -93.49921261



Feature ID Total Acres(74.6 ac)

圖

Manure Management Plan Form

Year by Year Manure Management Plan Summary

Page 3 instructions: Complete this form for each of the next four growing seasons, to demonstrate sufficient land base to apply manure over multiple crop years. If this page is <u>identical</u> for multiple years (e.g. every other year), submit only once for the identical years, and indicate which years the form represents. Footnotes are given on

Crop year(s): 2022 & 2025

	11 Correct Coil	Test for P ^{II}	(Yes or No)	Yes	Yes	:	Yes	Yes	Vac	Vor	Co- Vo		Ker I	ŝ	Voc.		Yes	Yes								T		
	Planned Application		gal/field ^{kk}	385011	339872	010200	CCCCTC 275850	887160	1345894	C	0	405300	791/02	DOURS	1275040	LOCOUN	400592	004770	0	0	0	0	G	0	0		5	8,897,886
p	Planned /		gal/acre	5161	4160	5127	5137	5137	5137	0	0	5137	5137	5137	4160	5137	7612	/CTC										e applied
×		HEL	"(N/Y)	z	z	Z	z	z	z	z	z	z	z	z	z	Z	2 2	2	T	1								ould be
F		P index	value	0.43	0.37	0.37	1.49	1.98	1.13	0.51	0.57	1.21	1.36	67.0	1.14	0.73	0 77	4	Ť	T		_						that co
9	Own, rent.		ient) ""	Rented	Rented	Rented	Rented	Rented	Rented	Rented	Rented	Owned	Owned	Rented	Rented	Owned	Owned											Total gallons that could be applied
5	Acres	manura		74.6	81.7	177.8	141.3	172.7	262	93.1	13.1	78.9	154	116.7	306.5	79.5	159.9											1911.8
4		Planned		Corn	Corn	Corn	Corn	Corn	Corn	Beans	Beans	Corn	Corn	Corn	Corn	Corn	Corn											e application
3		Mgt id "	2 (ا د	m	۷	A	۷	8	8	8	۷	4	A	60	<	∢			+		+						e appl
2	Field Location	ity Nan	35902230P2500 W1/2 NW 30 90 22 Aptiand Eranklin	W1 /2 NW1 2 00 22 ALACT (12 4)		Hardin	42892211P3000 SW, 11, 89, 22, Alden, Hardin	42892211P4000 SE & SE, NE, 11, 89, 22, Alden, Hardin	42892211P7000 NW & W1/2 & NE, NE, 11, 89, 22, Alden, Hardin	SW, 12, 89, 22, Alden, Hardin	42892212P4800 SW, SE, 12, 89, 22, Alden, Hardin	42892213P2500 W1/2, NW, 13 & SW, SW, 12, 89, 22, Alden, Hardin	SW, 14, 89, 22, Alden, Hardin	42892214P4000 S1/2 & NE, SE, 14, 89, 22, Alden, Hardin	42892214P7000 N1/2, 14, 89, 22, Alden, Hardin	42892223P2600 E1/2, NW & NW, NE, 23, 89, 22, Alden, Hardin	42892225P3000 SW, 25, 89, 22, Alden, Hardin											Total acres available for manur
 	1	Designation **	35902230P2500 V		S	42892203P4000 Hardin	42892211P3000 S	42892211P4000 S	42892211P7000	42892212P3000 S	42892212P4800 S	42892213P2500 V	42892214P3000 S	42892214P4000 S	42892214P7000 N	4289223P2600 E	42892225P3000 S											

09/2015 jk

Manure Management Plan Form

Year by Year Manure Management Plan Summary

Page 3

Instructions: Complete this form for each of the next four growing seasons, to demonstrate sufficient land base to apply manure over multiple crop years. If this page is <u>identical</u> for multiple years (e.g. every other year), submit only once for the identical years, and indicate which years the form represents. Footnotes are given on

Crop year(s): 2023

H	7	-	4		e		6			
				,	>	-	×	n	IO	II
Field	Field Location 1/4 of the1/4 SecTR			Acres	Own, rent,			Planned	Planned Application	Correct Soil
Designation ^{ee}	County Nam	Ngr 14 ff	Planned	manura ^{gg}	agreement (include	P index	HEL		:	Test for P ^{II}
3590223002500	35902730P7500 W11/2 NW 20 00 22 October Econdition	<u>,</u> (length of agreement) ""	value	"(N/)	gal/acre	gal/field ^{kk}	(Yes or No)
	W1/2, WW, 30, 30, 22, Uakianu, Frankin	J	Corn	74.6	Rented	0.43	z	5161	385011	Yes
0057470776074	42892202P2200 W 1/2, NW, 2, 89, 22, Alden, Hardin 15172 NF & N172 CF & NF CW 2 05 22 NA22	m	Corn	81.7	Rented	0.37	z	5137	419693	Yes
42892203P4000	72/ 2/ 22/ 24/ 2/ 2/ 2/ 2/ 2/ 2/ 2/ 2/ 2/ 2/ 2/ 2/ 2/	٩	U.L.	177 0	Dottod		:			
4289221123000	42892211P3000 StW 11 89 22 Alden Hardin	-		0.//1	veniea	0.3/	z	5137	913359	Yes
0000 111220024		A	Corn	141.3	Rented	1.49	z	5137	725858	Yes
42892211P4000	42892211P4000 SE & SE, NE, 11, 89, 22, Alden, Hardin	A	Corn	172.7	Rented	1.98	z	5137	887160	Yes
42892211P7000	42892211P7000 NW & W1/2 & NE, NE, 11, 89, 22, Alden, Hardin	8	Beans	262	Rented	1.13	z	0	0	Yes
42892212P3000	42892212P3000 SW, 12, 89, 22, Alden, Hardin	8	Corn	93.1	Rented	0.51	z	4160	387296	Vac
42892212P4800	42892212P4800 SW, SE, 12, 89, 22, Alden, Hardin	8	Corn	13.1	Rented	0.57	z	4160	54496	204 Vec
42892213P2500	42892213P2500 W1/2, NW, 13 & SW, SW, 12, 89, 22, Alden, Hardin	A	Corn	78.9	Owned	1.21	z	5137	405300	
42892214P3000	42892214P3000 SW, 14, 89, 22, Alden, Hardin	A	Corn	154	Owned	1.36	z	5137	791098	Ver
42892214P4000	42892214P4000 S1/2 & NE, SE, 14, 89, 22, Alden, Hardin	٨	Corn	116.7	Rented	0.79	z	5137	599488	Vor
42892214P7000	42892214P7000 N1/2, 14, 89, 22, Alden, Hardin	8	Corn	306.5	Rented	1.14	z	5137	1574491	Vac
42892223P2600	42892223P2600 E1/2, NW & NW, NE, 23, 89, 22, Alden, Hardin	A	Corn	79.5	Owned	0.73	z	5137	AN8207	Ve-
42892225P3000	SW, 25, 89, 22, Alden, Hardin		Corn	159.9	Owned	0 7 0	2 2	1171	76004	Yes
		-		C.CCT	- naliwo	7/.0	z	513/	821406	Yes
		T							0	
									0	
		1							0	
						_			0	
									0	
									0	
									0	
	-	1					-		0	
	Total acres available for manur	e app	e application	1911.8	Total gallons that could be applied	s that c	ould be	applied	8,373,056	

Manure Management Plan Form

Year by Year Manure Management Plan Summary

Page 3

Instructions: Complete this form for each of the next four growing seasons, to demonstrate sufficient land base to apply manure over multiple crop years. If this page is <u>identical</u> for multiple years (e.g. every other year), submit only once for the identical years, and indicate which years the form represents. Footnotes are given on

Crop year(s): 2024

7	н М	4	S	9		~	0		
			Acres	Own. rent.			Planned	Planned Application	
County Name	Mgt Id [#]	Planned	receiving	agreement (include	P index				Test for P ^{II}
35902230P2500 W1/2, NW, 30, 90, 22. Oakland Franklin	, c			length of agreement) "	value"	Σ	gal/acre	gal/field ^{kk}	(Yes or No)
42892202P2500 W1/2 NW 2 89 22 Alden Hardin	<u>م</u> ر		/4.0	Kented	0.43	z	5161	385011	Yes
51/2, NE & N1/2, SE & NE, SW, 3, 89, 22, Alden.	n	beans	81.7	Rented	0.37	z	0	0	Yes
Hardin	A	Corn	177.8	Rented	0.37	z	5137	012360	2
42892211P3000 SW, 11, 89, 22, Alden, Hardin	A	Corn	141.3	Rented	1.49	z	5127	CCCCTC	Yes
SE & SE, NE, 11, 89, 22, Alden, Hardin	4	Corn	172.7	Rented	1.98	z	5137	887160	Vac
42892211P7000 NW & W1/2 & NE, NE, 11, 89, 22, Alden, Hardin	8	Corn	262	Rented	1.13	z	4160	1089920	
SW, 12, 89, 22, Alden, Hardin	8	Corn	93.1	Rented	0.51	z	5137	478755	2 / 2 /
SW, SE, 12, 89, 22, Alden, Hardin	8	Corn	13.1	Rented	0.57	z	5137	67295	Vac Vac
42892213P2500 W1/2, NW, 13 & SW, SW, 12, 89, 22, Alden, Hardin	<	Corn	78.9	Owned	1 21	z	5127	405300	<u> </u>
42892214P3000 SW, 14, 89, 22, Alden, Hardin	A	Corn	154	Owned	1.36	z	5137	791/08	Yes
42892214P4000 S1/2 & NE, SE, 14, 89, 22, Alden, Hardin	A	Corn	116.7	Rented	0.79	z	5137	500A88	No.
42892214P7000 N1/2, 14, 89, 22, Alden, Hardin	в	Beans	306.5	Rented	1.14	z	С	000000	
42892223P2600 E1/2, NW & NW, NE, 23, 89, 22, Alden, Hardin	A	Corn	79.5	Owned	0.73	z	5137	408207	
	∢	Corn	159.9	Owned	0.72	: z	5137	871406	Yes
								C	B
								0	
	-							0	
	+		-					0	
	-							0	
	+							0	
	+							0	
	+							0	
	- *					-			
l otal acres available for manure application	applic	ation	1911.8	Total gallons that could be applied	s that c	ould be	applied	7,572,550	



Info: 35902230P2500

File: profiles/default

Inputs:

Location: USA\lowa\Franklin County

Soil: SSURGO\Franklin County, Iowa\1226 Lawler Ioam, 0 to 2 percent slopes, rarely flooded\Lawler Loam rarely flooded 80%

Avg. slope steepness: 1.0 %

Yield units # yield units, #/ac bushels 174 00	
Vegetations/Corn, grain, high yield	
managements/CMZ 04/c.Other Local Mgt Records/*CC North	

Subsurface drainage: (none) Adjust res. burial level: Normal res. burial Diversion/terrace, sediment basin: (none) Contouring: a. rows up-and-down hill Strips/barriers: (none)

0.56 t/ac/yr Soil loss erod. portion: 0.56 t/ac/yr Detachment on slope: 0.56 t/ac/yr Sediment delivery: 0.56 t/ac/yr Soil loss for cons. plan: Outputs: T value: 3.0 t/ac/yr

Avg. ann. total biomass removal: 0 lb/ac Surf. cover after planting: 59 % Crit. slope length: 300 ft

	05	Sull. res. cov. after op. %	10	40	54	10	67	10		DC.	L	00
	Vedetation								L Corn, grain, high vield			
Onomition	Cherall	Manure injector, liquid high disturb 30 inch		Chisel st nt		Cultivator, field 6-12 in sweeps		Flanter, double disk opnr w/fluted coulter		rialvest, kiliting crop subct standing shirbhle		
Date	012122	0/1/1	11/2/0	0/7/1	111214	4/ 12/ 1	A14511	- 5	10/20/1	- 5-5		

USDA NRCS International Source V. 1/22/2007

lowa Phosphorus Index

Credits: Iowa State University USDA National Soil Tilth Laboratory USDA Natural Resource Conservation Service



Info: 42892202P2500

File: profiles/default

Inputs:

Soil: Hardin County, Iowa\138B Clarion loam, 2 to 6 percent slopes\Clarion Loam 85% Slope length (horiz): 98 ft Location: USANowa/Hardin County Avg. slope steepness: 3.0 %

	<u>44</u>	1 riciu uritis # yield units, #/ac		222.00	000	222.00	000	04.000
	Viold unite	LICIU UTILS	hickolo	Siplisna	-lodoid	SIDLISION	iq	ñ
	Vedetation		vedetations/Corn arain		Vedetations/Corn arain		Vegetations/Soybean, mw 30 in rows	
Management		Intanagements/CM/Z 04/c. Other Local Mot Records/*CCR North		I managements/CIMZ 04/c Other I ocal Mort Records/*CCD Morter		I managements/CMZ 04/c Other I acal Mat Decender + CCB + 12 - 4	VIDI NOCIONAL COD NOLLI	

Diversion/terrace, sediment basin: (none) Subsurface drainage: (none) Adjust res. burial level: Normal res. burial Contouring: a. rows up-and-down hill Strips/barriers: (none)

Soil loss for cons. plan: 1.00 t/ac/yr Sediment delivery: 1.00 t/ac/yr Soil loss erod. portion: 1.00 t/ac/yr Detachment on slope: 1.00 t/ac/yr Outputs: T value: 5.0 t/ac/yr

0 lb/ac % -Surf. cover after planting: Avg. ann. forage harvest: Crit. slope length: 98 ft

		SUIT. res. cov. after op, %	80	en En		57		an	06	82
	Varatation	v cgetation			Corn arain					
Oncertica	Operation	Manure injector lightid high district 30 inch	field 6-10		Planter, double disk opnr	Hanvest killing cron Konst standing at the	VIIII A CIUD JUDI	Manure injector, liquid high disturb.30 inch	Cultivator field & 40 in among	CURITARIOI, ITERU 0-12 III SWEEDS
Dato	Laio Laio	10/30/0	4/16/1	ADAIA	412411	10/23/1		10/31/1	41712	

	Corn, grain 83	Sovhean mw 30 in rour		61
Planter, double disk onnr	Harvest, killing crop 50pct standing stubble	Planter, double disk opnr	Harvest, killing crop 50pct standing stubble	
416 -	10/23/2	5/8/C	10/12/3	

USDA NRCS International Control Control Control V. 1722/2007

lowa Phosphorus Index

Credits:

Iowa State University USDA National Soil Tilth Laboratory USDA Natural Resource Conservation Service

	= Overall P Index 0.37
	Tile / Subsurface Recharge Flow STP Tile/Sub Factor x Pl 1.00 0.07 0.07
5	RCN STP P App Runoff + Factor x (Factor + Factor) = PI 1.76 0.13 0.00 0.24
4	STP Erosion actor = PI 0.77 0.06
rosion	Buffer Enrichment Factor x Factor x 1 1.00 1.10
Erc	x SDR x 0.07
	Gross Erosion x 1.00
Field Number	42892202P2500



Info: 42892203P4000

File: profiles/default

Inputs:

Soil: SSURGO\Hardin County, Iowa\138B Clarion Ioam, 2 to 6 percent slopes\Clarion Loam 85% Location: USANowa/Hardin County Slope length (horiz): 98 ft Avg. slope steepness: 3.0 %

units, #/ac	00
eld units # yield oushels 7-	Ĵ
on Y ain, high yield I	
<u>Vegetati</u> getations\Corn, gr	
ds*CC North ve	
Management c.Other Local Mgt Recor	lown hill
Managements/CMZ 04\c. Other Local	Contouring: a. rows up-and-down hill
managemen	Contouring: a. rows

Diversion/terrace, sediment basin: (none) Adjust res. burial level: Normal res. burial Subsurface drainage: (none) Strips/barriers: (none)

Soil loss for cons. plan: 0.72 trac/yr Sediment delivery: 0.72 trac/yr <u>Outputs:</u> T value: 5.0 t/ac/yr

Avg. ann. total biomass removal: 0 lb/ac Surf. cover after planting: 65 % Crit. slope length: 98 ft

	Cliff rac and all	JUIL 185. COV. ATTER OD, %	88	5-5	/0	63		60	00
	Vegetation						Corn, grain, high vield	5000	
Oneration		Manure Injector, liquid high disturb 30 inch	100	-1	Cultivator, field 6-12 in sweeps	Planter, double disk onnr w/finted oonto-		rial vest, killing crop supct standing stubble	
Date	44/4/0	0/1/11	11/2/0	AIADIA	4/ 12/ 1	4/15/1	10/20/1	- 0-10-10-10-10-10-10-10-10-10-10-10-10-10	

USDA NRCS Internet Conversion Sands V. 1/22/2007

Fleid Number

lowa Phosphorus Index

Credits: Iowa State University USDA National Soii Titth Laboratory USDA Natiral Resource Concerned

vation Service	
urce Conserv	
Vatural Reso	
USDA P	

= Overall P Index 0.37
ubsurface Recharge STP Tile/Sub C Factor = Pl 0.07 0.07
off + Tile / Suf off Flow 25 1.00
off PApp Run Factor) = PI
Runo CN STP Stor X (Factor + 1.53 0.16
+ Erosion RCN PI Factor
ment STP Cor X Factor = 1.10 0.80
Erosion Buffer Enrich Factor X Fac
Erosion Sediment Buffer E X Trap Factor X SDR X Factor X 2 1.00 0.07 1.00
3ross Sediment rosion x Trap Facto 0.72 1.
6r 52203P4000 Ero
428922



Info: 42892211P3000

File: profiles/default

<u>Inputs:</u>

Soil: Hardin County, Iowa\638C2 Clarion-Storden Ioams, 5 to 9 percent slopes, moderately eroded\Clarion loam moderately eroded 55% Location: USANowa/Hardin County Avg. slope steepness: 7.0 %

	# vield units #/ac	185.00	00.001
	Yield units	bushels	
Management	managements/CM7 04/c Other ccs Mat Boostation	generations/Corn, grain grain grain grain grain grain grain grain grain	

Diversion/terrace, sediment basin: (none) Adjust res. burial level: Normal res. burial Contouring: a. rows up-and-down hill Subsurface drainage: (none) Strips/barriers: (none)

Soil loss erod. portion: 2.4 t/ac/yr Detachment on slope: 2.4 t/ac/yr Soil loss for cons. plan: 2.4 t/ac/yr Sediment delivery: 2.4 t/ac/yr Outputs: T value: 5.0 t/ac/yr

0 lb/ac Surf. cover after planting: 63 % Avg. ann. forage harvest: Crit. slope length: 98 ft

Surf rac con offer an 0/	our. 100. UV. aller UD, %	87	5	PE PE	00	00		63		00	00
Vedetation	10000000							Corn arain	1100		
Uperation		I manure injector, liquid high disturb.30 inch		Chisel, st. pt.		Cultivator, field 6-12 in sweeps		righter, gouble disk opnr		L Harvest, Killing crop 50pct standing stubble	
 nale	11/10	2111	1100	11/2/1	11011	1/71/b	114514	- 5- 7-		1/02/01	

USDA MRCS

lowa Phosphorus Index

Credits: Iowa State University USDA National Soil Tilth Laborat

		Oelvice	
Laworatory	Concentation		
	ral Resource		
	USDA Natu		



Info: 42892211P4000

File: profiles/default

Inputs:

Soil: Hardin County, Iowa\138C2 Clarion Ioam, 6 to 10 percent slopes, moderately eroded\Clarion Loam moderately eroded 85% Slope length (horiz): 98 ft Location: USANowa/Hardin County Avg. slope steepness: 8.0 %

# wold	# yield utilis, #/ac 213.00
Vield unite	bushels
Vegetation	vegetations/Corn, grain, high yield
Management	managements/CM/Z 04/c.Other Local Mgt Records/*CC North

Diversion/terrace, sediment basin: (none) Adjust res. burial level: Normal res, burial Contouring: a. rows up-and-down hill Subsurface drainage: (none) Strips/barriers: (none)

Soil loss for cons. plan: 2.1 t/ac/yr Soil loss erod. portion: 2.1 t/ac/yr Detachment on slope: 2.1 t/ac/yr Sediment delivery: 2.1 t/ac/yr Outputs: T value: 5.0 t/ac/yr

0 lb/ac 64 % Surf. cover after planting: Avg. ann. forage harvest: Crit. slope length: 98 ft

	I SUTT RES COV atter OD %	0/ 10 min 200 min 200 /0	88		00	δζ	EA EA	5	68
Varatation	v cAcialiUI						Corn, grain, high vield		
Operation		Manure Injector, liquid high disturb.30 inch	Chicol of at	CHISCI, SL. DL.	Cultivator field & 10 in annear	Planter double disk oppr.w/fluted coulter		Harvest, killing crop 50pct standing stubble	
Date	4 4 14 10	0/1/11	11/0/0	11210	4/12/1	 4/15/1			

USDA NRCS Investmenter Contraction Server

lowa Phosphorus Index

lowa State University USDA National Soil Tilth Laboratory USDA Natural Resource Conservation Service Credits:

	+ Tile / Subsurface Recharge = Overall off Flow STP Tile/Sub P Factor x Factor = P1 52 1.00 0.15 0.15 1.98
-	Runoff Hunoff + RCN STP P App Runoff Factor X (Factor Factor PI 1.76 0.93 0.00 1.62
	ffer Enrichment STP Erosion ctor x Factor x Factor = Pl 1.00 1.10 1.44 0.20
Erosion	Gross Sediment Buffer Erosion x Trap Factor x SDR x Factor 2.10 1.00 0.06 1.00
Field Number	42892211P4000



Info: 42892211P7000

File: profiles/default

Inputs:

Location: USA\lowa\Hardin County

Soil: SSURGO\Hardin County, Iowa\638C2 Clarion-Storden complex, 6 to 10 percent slopes, moderately eroded\Clarion Loam moderately Avg. stope steepness: 8.0 % 98 ft Slope length (horiz):

Yield units | # yield units, #/ac 200.00 200.00 bushels bushels managements/CMZ 04\c. Other Local Mgt Records*CCB North | vegetations\Soybean, mw 7in rows managements/CMZ 04/c. Other Local Mgt Records/*CCB North vegetations/Corn, grain, high yield vegetations/Corn, grain, high yield Vegetation managements/CMZ 04/c. Other Local Mgt Records/*CCB North Management

58.000

pq

Diversion/terrace, sediment basin: (none) Adjust res. burial level: Normal res. burial Contouring: a. rows up-and-down hill Subsurface drainage: (none) Strips/barriers: (none)

Soil loss for cons. plan: 3.8 t/ac/yr Soil loss erod. portion: 3.8 t/ac/yr 3.8 t/ac/yr Sediment delivery: 3.8 t/ac/yr Detachment on slope: Outputs: T value: 5.0 t/ac/yr

0 lb/ac Avg. ann. total biomass removal: Surf. cover after planting: -- % Crit. slope length: 98 ft

	Surf roc on other - of	UNIV. 153. CUV. AILET OD. %	73	75	25	01	22	02	65
	Vegetation					Corn and Link	COULT, GTAIN, NIGN VIELD		
Oneration		Manure Injector, liquid high disturb 30 inch	Chical at at	Cultivator fold & 12 in and	Diantor double state			Tal Vest. Killing crop 50 hot standing studels	
Date	10/20/0	nincin-	11/1/0	4/16/1	4/24/1		10/03/1	10401	

01	62	Corn, grain, high yield 60	88	Sovhean mur 7in zone	68 88	
Manure injector, liquid high disturb.30 inch	Cultivator, field 6-12 in sweeps	Hanter, double disk opnr Harvest, killing crop 50pct standing shubble	Cultivator field 6.12 in auto-2	Planter, double disk opnr	Harvest, killing crop 30pct standing stubble	
16, 11/1/1	4/17/2	10/23/2	10/25/2 5/1/3	5/8/3	101 1213	

USDA NPCS v. 1/22/2007

Field Number

lowa Phosphorus Index

Credits: Iowa State University USDA National Soil Tilth Labr USDA Natural Resource Cons

	Service
Lauuratory	
	Resource
	A Natural
	2

= Overall P 1.13
+ Tile / Subsurface Recharge Flow STP Tile/Sub Factor x Factor = PI 1.00 0.07 0.07
RunoffRCNSTPP AppRunoffFactorXFactor+Factor1.530.520.000.79
+ Enrichment STP Erosion Factor = P1 1.10 1.09 0.26
Treid Number Gross Sediment Erosion Erosion X Trap Factor X SDR X Factor X 3.80 1.00 0.06 1.00



Info: 42892212P3000

File: profiles/default

Inputs:

Location: USANowa\Hardin County Soil: SSURGO\Hardin County, Iowa\138B Clarion loam, 2 to 6 percent slopes\Clarion Loam 85% Avg. slope steepness: 3.0 % Slope length (horiz): 98 ft

	rieid units # yield units, #/ac	nels 222.00	hels 222.00	bu 64.000
ement Vegetation	al Mgt Records*CCB North vegetations\Corn grain high viol	ritariagements/CMZ 04/c. Other Local Mgt Records/*CCB North venerations/com, grant, right yield bushels	anagements/CMZ 04/c. Other Local Mot Records/*CCB North vegetation/s/Colin, grain, high yield bushels	but have a second and the second second and the second sec

Adjust res. burial level: Normal res. burial Diversion/terrace, sediment basin: (none) Contouring: a. rows up-and-down hill Subsurface drainage: (none) Strips/barriers: (none)

Soil loss for cons. plan: 1.2 t/ac/yr Soil loss erod. portion: 1.2 t/ac/yr Detachment on slope: 1.2 t/ac/yr Sediment delivery: 1.2 t/ac/yr Outputs: T value: 5.0 t/ac/yr

Avg. ann. total biomass removal: 0 lb/ac Surf. cover after planting: -- % Crit. slope length: 98 ft

	Surf ras con office of	Curr. 100. UV. diler 00. %	76		37	10	17		G7	07	/0	ſ	
	Vegetation							Corn. grain, high vield					
Oneration	Monute initiation in the second secon	Iviature Injector, liquid high disturb 30 inch	Chisel et nt		Cultivator, field 6-12 in sweens		Planter, double disk onnr		Harvest, Killing crop 50bct standing studble		INTARTURE INJECTOR, liquid high disturb 30 inch		
Date	10/30/0	00000	11/1/0	11411	- 101 /+	LIVCIV	11-71-	10/02/1	1 107/01	10/31/1			

Chisel, st. pt. Cultivator, field 6-12 in sweeps Planter, double disk opnr Harvest, killing crop 50pct standing stubble Chisel, st. pt. Cultivator, field 6-12 in sweeps Planter, double disk opnr Harvest, killing crop 30pct standing stubble		SE C	60	Corn, grain, high vield		0.0	60	Sovbean mw 7in rows	12 24 24 24 24 24 24 24 24 24 24 24 24 24	06
4/17/2 4/17/2 4/22/2 10/23/2 5/1/3 5/8/3 10/12/3	Chisal at nt	Cultivator field 6-13	Planter double d	Harvest killing cron 50mc	to logo	Cultivator field 6 42	Diantor double	Hannot hilling on	1 idi vesi, Kiliing crop 30pc	

USDA NIVC

Field Number

lowa Phosphorus Index

Iowa State University USDA National Soil Tiith Laboratory USDA Natural Resource Conservation Service Credits:

Tile / Subsurface Recharge = Overall Flow STP Tile/Sub P actor x Factor = Pl Index 1.00 0.07 0.07 0.51
RCN STP P App Runoff F Factor X (Factor + Factor) = PI Fe 1.53 0.23 0.00 0.35
+ Enrichment STP Erosion Factor z Factor z Pl 1.10 0.85 0.08
Erosion Erosion Gross Sediment Buffer Erosion X Trap Factor X 1.20 1.00 0.08 1.00
ried number 42892212P3000



Info: 42892212P4800

File: profiles/default

Inputs:

Soil: SSURGO\Hardin County, Iowa\27B Terril Ioam, 2 to 6 percent slopes\Terril Loam 80% Location: USANowa/Hardin County Avg. slope steepness: 3.0 % Slope length (horiz): 98 ft

	YIeid units # yield units. #/ac	219.00	219.00	64.000
Victor i	rieia unit	bushels	bushels	nq
Vedetation	Vedetational	North vegetations/corn, grain, high yield	North Vegetations/Corn, grain, high yield	worm I vegetations/Soybean, mw 7in rows
Management	Interregements/CIMZ 04/c. Other Local Mat Records/*CCB North	managements/CMZ 04/c. Other Local Mot Records/*CCB North	managements/CMZ 04/c. Other Local Mot Records/*CCB North	

Subsurface drainage: (none) Adjust res. burial level: Normal res. burial Diversion/terrace, sediment basin: (none) Contouring: a. rows up-and-down hill Strips/barriers: (none)

Soil loss for cons. plan: 1.4 t/ac/yr Soil loss erod. portion: 1.4 t/ac/vr Detachment on slope: 1.4 t/ac/yr Sediment delivery: 1.4 t/ac/yr Outputs: T value: 5.0 t/ac/yr

Avg. ann. total biomass removal: 0 lb/ac Surf. cover after planting: -- % Crit. slope length: 98 ft

		Surf ras only after an al	2011. 100. UV. allel UV, %	76		37	10	77		C7	10	0/	10	~~~~~~~~~~~~~~~~~~~~~~~~~~~~~~~~~~~~~~~
	11	Vegetation							Corn. grain. high vield					
	Oberation	Manura in a start a start in a st	INTERPRETED INTERIOR INCOMENTATION OF A MARTINE 30 INCH	Chisel et nt		Cultivator, field 6-12 in sweens		Planter, double disk onnr		Harvest, Killing crop 50bct standing stubble		Ivianure injector, jiguid high district 30 inch		
Data	במנט	10/30/0	2000	11/1/0	111611	101/	FINCIN	412411	10/22/1	10701	10/21/1	1/10/01		

	BE		Corn. grain high vield	62	68	99	52	Sovbean mw 7in rows	0/	06
Chisel st nt	Cultivator field 6-12 in success	Display double dist		1 rai vest, killing crop 50pct standing stubble	Chisel, st. pt.	Cultivator field 6-12 in sweens	Planter double dist		Traivest, Killing crop 30pct standing stubble	
11	4/17/2	4/22/2	10/23/2	10/08/0	ZICZICI	5/1/3	5/8/3	10/12/3	013 10	

USDA NRCS v. 1/22/2007

Field Number

lowa Phosphorus Index

Iowa State University USDA National Soil Tiith Laboratory USDA Natural Resource Conservation Service Credits:

+ Tile / Subsurface Recharge = Overall Flow STP Tile/Sub P Factor x Factor = PI Index 1.00 0.07 0.07 0.57
+ Runoff Annoff Annoff Factor X (Factor + Factor) = PI
Erosion Buffer Enrichment STP Erosion SDR x Factor x Factor = Pl 0.12 1.00 1.10 0.84 0.1
Trend Number Erosion Gross Sediment Buffer Erosion X Trap Factor X SDR X Factor X 42892212P4800 1.40 1.00 0.12 1.00



Info: 42892213P2500

File: profiles/default

Inputs:

Soil: Hardin County, Iowa\138B Clarion Ioam, 2 to 6 percent slopes\Clarion Loam 85% Slope length (horiz): 98 ft Location: USANowa/Hardin County Avg. slope steepness: 3.0 %

Yield units # yield units, #/ac	bushels 222.00
Vegetation	I vegetations/Corn, grain, high yield
Management managements/CMZ 04/c Other ocal Mct Becorde/*CC North	

Subsurface drainage: (none) Adjust res. burial level: Normal res. burial Diversion/terrace, sediment basin: (none) Contouring: a. rows up-and-down hill Strips/barriers: (none)

Soil loss for cons. plan: 0.72 t/ac/yr Soil loss erod. portion: 0.72 t/ac/yr Detachment on slope: 0.72 t/ac/yr Sediment delivery: 0.72 t/ac/yr Outputs: T value: 5.0 t/ac/yr

0 lb/ac 65 % Surf. cover after planting: Avg. ann. forage harvest: Crit. slope length: 98 ft

	Surf rac con offer on of	Juli. 100. UUV. allel Up, %	88	67	63		co	06
	Vedetation	þ				Corn arain high vield	הייין מימוין, יוושון אוכום	
Oneration	Occianon	Manure injector, liquid high disturb.30 inch	Chisel st nt	Чc		Planter, double disk opnr w/fluted coulter	Harvest killing cron 60nct standing attribut	Todoo do lo Brinner
Date		11/1/0	11/2/0	4/12/14	A 14 E 14	1/01/14	10/20/1	

USDA NRCS UNITABLE CONTRACTOR DUCK

lowa Phosphorus Index

Iowa State University USDA National Soil Tiith Laboratory USDA Natural Resource Conservation Service Credits:

	Tile / Subsurface Recharge = Overall Flow STP Tile/Sub P Factor = Pi Index 1.00 0.15 0.15 1.21
	RCN STP P App Runoff Factor X (Factor + Factor) = Pl 1.76 0.57 0.00 1.00
+	Enrichment STP Erosion <u>x Factor x Factor = Pl</u> 1.10 1.13 0.06
Erosion	Sediment Buffer <u>x</u> Trap Factor x SDR x Factor 1.00 0.07 1.00
Field Number	Gross Erosion 42892213P2500 0.72



Info: 42892214P3000

File: profiles/default

Inputs:

Soil: SSURGO\Hardin County, Iowa\138C2 Clarion Ioam, 6 to 10 percent slopes, moderately eroded\Clarion Loam moderately eroded 85% Location: USANowa/Hardin County Avg. slope steepness: 8.0 %

# yield units, #/ac 213.00	
Yield units bushels	
, high yield	
Vegetation vegetations/Corn, grain	
A*CC North	
Mgt Records	
Aanagement Other Local	
Ma s\CMZ 04\c.O	
managements/CMZ 04	Contouring a source and a
2	

Diversion/terrace, sediment basin: (none) Adjust res. burial level: Normal res. burial Contouring: a. rows up-and-down hill Subsurface drainage: (none) Strips/barriers: (none)

Soil loss for cons. plan: 2.1 t/ac/yr Sediment delivery: 2.1 t/ac/yr Soil loss erod. portion: 2.1 t/ac/yr Detachment on slope: 2.1 t/ac/yr Outputs: T value: 5.0 t/ac/yr

0 lb/ac Avg. ann. total biomass removal: Surf. cover after planting: 64 % Crit. slope length: 98 ft

	Surf. res. cov. after on %	88	66	62	64	89
	vegetation				Corn, grain, high yield	
Oberation	Manure injector linuid high disturb 20 inch	isel, s			Harvest, killing cron 50nct standing stubble	222
Date	11/1/0	11/2/0	4/12/1	4/15/1	10/20/1	

USDA NIKC

lowa Phosphorus Index

lowa State University USDA National Soil Tiith Laboratory USDA Natural Resource Conservation Service Credits:

Erosion	Buffer Enrichment STP Funoff + Tile / Subsurface Recharge = Overall : SDR X Factor X Factor X Factor X Factor X Factor X Factor X Pactor X Factor X Factor X Factor X Factor Y
	Gross Sediment Buffer Erosion x Trap Factor x SDR x Factor > 2.10 1.00 0.06 1.00
Field Number	E 42892214P3000



Info: 42892214P4000

File: profiles/default

Inputs:

Location: USANowa\Hardin County Soil: Hardin County, Iowa\138B Clarion Ioam, 2 to 5 percent slopes\Clarion loam 100% Avg. slope steepness: 3.0 % Slope length (horiz): 98 ft

	nits # vield units # 100	n high alling #/ac	els 223.00
	Yield u		pushe
	Vegetation	· · · · · · · · · · · · · · · · · · ·	vegerations/corn, grain
Managament		I managements/CMZ 04/C. Other Local Mor Records/*CC North	

Diversion/terrace, sediment basin: (none) Adjust res. burial level: Normal res. burial Contouring: a. rows up-and-down hill Strips/barriers: (none) Subsurface drainage: (none)

Soil loss for cons. plan: 0.74 t/ac/yr Soil loss erod. portion: 0.74 t/ac/yr Detachment on slope: 0.74 t/ac/yr Sediment delivery: 0.74 t/ac/yr Outputs: T value: 5.0 t/ac/yr

0 lb/ac 69 % Surf. cover after planting: Avg. ann. forage harvest: Crit. slope length: 98 ft

Vedetation Surf ras cov after on %	01. 100. 001. 01. /0		67	09 VO	92
Vedetation	1000000			Corn arain	0
Operation	Manure injector, liquid high disturb 30 inch	Chisel, st. pt.	Cultivator, field 6-12 in sweeps		stubble
Date	11/1/0	11/2/0	4/12/1	4/15/1	10/20/1

USDA NRCS v. 1122/2007

lowa Phosphorus Index

Credits: Iowa State University USDA National Soil Titth Laboratory USDA Natural Resource Conservation Service

	P P Index	0./9
	File / Subsurface Recharge : Flow STP Tile/Sub Factor × Factor = PI 1.00 0.07 0.07	
Runoff	P App Runoff + Factor) = PI 0.00 0.67	
+ Ru	RCN STP Factor X (Factor 1.53 0.44	
	int STP Erosion <u>X Factor = Pl</u> 0 1.02 0.05	
Erosion Ruffor Control	X Factor X Factor 1.1 1.1 1.1	
Sediment	Erosion X Trap Factor X SDR X Factor) 0.74 1.00 0.06 1.00	
ield Number Gross	Erosion : 214P4000 0.74	
Ē	42892	



Info: 42892214P7000

File: profiles/default

Inputs:

Soil: Hardin County, Iowa\138C2 Člarion Ioam, 5 to 9 percent slopes, moderately eroded\Clarion loam moderately eroded 95% Location: USANowa/Hardin County

Avg. slope steepness: 8.0 %

	******	Jeru units # yield units, #/ac	00 010	213.00	010	213.00	000	000.20
	Viold units	Cillin nisi	hushele	CIDIICNO CIDI	hucholo	SIDUSION	ļ	2
	Vedetation		vegetations/Corn. grain		Vedetations/Corn arain	11210	L vegetations/Soybean, mw 30 in rows	
Management		Internagements/CMZ 04/C. Other Local Mot Records/*CCB North		I IIIaliagements/CMZ 04/C Other I ocal Mot Records/*CCD North		managements/CMZ 04/c Other I ocal Mut Recorder #COB No.46		

Diversion/terrace, sediment basin: (none) Adjust res. burial level: Normal res. burial Contouring: a, rows up-and-down hill Subsurface drainage: (none) Strips/barriers: (none)

Soil loss erod. portion: 2.9 t/ac/yr Detachment on slope: 2.9 t/ac/yr Soil loss for cons. plan: 2.9 t/ac/yr Sediment delivery: 2.9 t/ac/yr Outputs: T value: 5.0 t/ac/yr

0 lb/ac % --Avg. ann. forage harvest: Surf. cover after planting: Crit. slope length: 98 ft

		SUIT. Fes. Cov. after on %	6/	58		55		000		80	20	SO SO
	Variation	rederation i			Corn aroin							
Domition	Operation	- line in bi	Cultivator, field 6-12 in sweens			Villing aron 60m			Ivianure injector, liquid high disturb 30 inch		Cultivator, field 6-12 in sweeps	
Date	ממני	10/30/0	4/16/1	11DCID	1 11-211-	10/03/1	- 10710-	40/34/4	1/10/01	A14710	4/1/12	

	_			
	82	92	91	06
Corn and		Sovhean mw 30 in mine	2010 111 00 MILL 1000	
Planter, double disk opnr	Harvest, killing crop 50pct standing stubble	Planter, double disk opnr	Harvest, killing crop 50pct standing stubble	
4122	10/23/2	5/0/2	10/12/3	

USDA NRCS Internation Enviro

lowa Phosphorus Index

Credits:

Iowa State University USDA National Soil Tiith Laboratory USDA Natural Resource Conservation Service

+ Tile / Subsurface Recharge = Overall Flow STP Tile/Sub P Factor x Factor = P! Index 1.00 0.07 0.07 1.14
+ Runoff richment STP Erosion RCN STP P App Runoff Factor x Factor = PI Factor x (Factor + Factor) = PI 1.10 1.07 0.20 1.76 0.50 0.00 0.87
Field Number Erosion Gross Sediment Buffer Enter Erosion X Trap Factor X 42892214P7000 - 2.90 1.00 0.06 1.00



Info: 4289223P2600

File: profiles/default

Inputs:

Soil: SSURGO\Hardin County, Iowa\138B Clarion loam, 2 to 6 percent slopes\Clarion Loam 85% Location: USANowa/Hardin County Avg. slope steepness: 3.0 %

Vield units # yield units, #/ac bushels 222 00	00.777
Vegetations/Corn, grain, high yield	
Managements/CMZ 04\c.Other Local Mgt Records	Contouring: a. rows up-and-down hill

Diversion/terrace, sediment basin: (none) Adjust res. burial level: Normal res. burial Subsurface drainage: (none) Strips/barriers: (none)

Soil loss for cons. plan: 0.72 t/ac/yr Soil loss erod. portion: 0.72 t/ac/yr Detachment on slope: 0.72 t/ac/yr Sediment delivery: 0.72 t/ac/yr <u>Outputs:</u> T value: 5.0 t/ac/yr

0 lb/ac Surf. cover after planting: 65 % Avg. ann. total biomass removal: Crit. slope length: 98 ft

	Suff. res. cov. after on %	00 / /0	RO	67	63	S.S.		AU AU
	Vegetation					Corn, grain, high yield		
Oneration	Manure injector liquid bick disturt on : .		Chisel, st. pt.	Cultivator. field 6-12 in sweens	Planter, double disk opnr w/fluted coultor	Harvest killing cron 60not standing at 1411	and a second sec	
Date	11/1/0	11/0/0	0/7/1	4/12/1	4/15/1	10/20/1		

USL)A NINC

Field Number

lowa Phosphorus Index

Iowa State University USDA National Soil Tiith Laboratory USDA Natural Resource Conservation Service Credits:

Tile / Subsurface RechargeOverallFlowSTPTile/SubFactorXFactor1.000.070.73
+ Runoff + + Runoff + + RCN STP P App Runoff + Factor x (Factor + Factor) = PI - 1.53 0.39 0.00 0.60
Erosion Buffer Enrichment STP Erosion X Factor X Factor = P1 1.00 1.10 0.99 0.05
Erosion Erosion Gross Sediment Buffer Erosion x Trap Factor x 0.72 1.00 0.07 1.00
Freid Number 4289223P2600



Info: 42892225P3000

File: profiles/default

<u>Inputs:</u>

Soil: SSURGO\Hardin County, Iowa\138B Clarion loam, 2 to 6 percent slopes\Clarion Loam 85% Location: USANowa/Hardin County Avg. slope steepness: 3.0 % Slope length (horiz): 98 ft

	Yield units # yield units #/ac	bushels 222.00	
Management	managements/CMZ 04/c. Other Local Mat Records/*CC North Vocation	in the second of	

Subsurface drainage: (none) Adjust res. burial level: Normal res. burial Diversion/terrace, sediment basin: (none) Contouring: a. rows up-and-down hill Strips/barriers: (none)

Soil loss for cons. plan: 0.72 t/ac/yr Soil loss erod. portion: 0.72 t/ac/yr Detachment on slope: 0.72 t/ac/yr Sediment delivery: 0.72 t/ac/yr Outputs: T value: 5.0 t/ac/yr

0 lb/ac Avg. ann. total biomass removal: Surf. cover after planting: 65 % Crit. slope length: 98 ft

	Vegetation Surf. res. cov. after op. %	89	67	63	Corn, grain, high yield	90
Oberation		isel		-12	Harvest killing cron 50nct standing attribute	00 00 00 00 00 00 00 00 00 00 00 00 00
Date	11/1/0	11/2/0	4/12/1	4/15/1	10/20/1	

USDA NICC

lowa Phosphorus Index

()

Credits: Iowa State University USDA National Soil Tilth Laboratory USDA Natural Resource Conservation Service

CY2022

Page 7

Manure Management Plan Form

Appendix A8: Iowa Ag Statistics County Corn and So	ybean Yield Averages, 2016-2020
--	---------------------------------

		Corn	,		Soybeans	rage /
	5-yr. avg.	5-yr. ave.	Avg. yield	5-yr. avg.	5-yr. ave.	Avg. yield
	yield	yield + 10%	of 4 highest	yield	yield + 10%	of 4 highest
County	(bu/ac)	(bu/ac)	(bu/ac)	(bu/ac)	(bu/ac)	(bu/ac)
Adair	172	189	178	52	57	53
Adams	181	199	183	55	60	55
Allamakee	196	215	198	55	61	56
Appanoose	162	178	167	47	52	49
Audubon	197	217	203	56	61	58
Benton	195	214	207	59	65	59
Black Hawk	200	219	207	57	63	58
Boone	190	209	197	55	60	56
Bremer	207	228	212	57	63	58
Buchanan	208	229	213	57	63	57
Buena Vista	192	211	193	56	62	57
Butler	207	227	210	56	62	57
Calhoun	191	210	199	55	60	57
Carroll	199	219	211	58	64	59
Cass	188	207	193	55	60	57
Cedar	202	222	213	60	66	46
Cerro Gordo	192	212	195	55	61	56
Cherokee	206	227	211	62	68	64
Lhickasaw	199	218	202	54	59	55
Clarke	153	168	159	47	51	47
Clay	182	201	188	54	60	56
Clayton	203	223	206	59	65	60
Clinton	203	223	209	59	65	59
Crawford	213	235	221	60	67	62
Dallas	180	198	190	53	58	55
Davis	161	177	174	48	53	51
Decatur	159	175	167	48	53	49
Delaware	208	229	212	61	68	63
Des Moines	195	214	199	60	66	61
Dickinson	180	198	184	54	59	55
Dubuque	211	232	214	59	65	60
Emmet	189	207	197	55	60	57
Fayette	198	218	203	57	63	58
Floyd	195	215	198	54	59	55
Franklin	200	220	204	57	63	58
Fremont	193	212	196	54	60	55
Greene	193	212	203	56	61	57
Grundy	207	228	213	61	67	63
Guthrie	187	206	196	54	59	56
imilton	192	211	198	54	59	55
Hancock	194	214	199	56	62	58
Hardin	199	219	210	57	63	58

Manure Management Plan Form

Appendix A8: Iowa Ag Statistics County Corn and Soybean Yield Averages, 2016-2020 (continued)

County	5-yr. avg. yield (bu/ac)	Corn 5-yr. ave. yield + 10% (bu/ac)	Avg. yield of 4 highest (bu/ac)	5-yr. avg. yield (bu/ac)	Soybeans 5-yr. ave. yield + 10% (bu/ac)	Avg. yield of 4 highest (bu/ac)
Harrison	193	212	197	54	60	55
Henry	185	203	190	58	64	59
Howard	195	214	197	53	59	54
Humboldt	192	211	199	56	62	57
Ida	211	232	216	61	67	62
lowa	196	216	207	54	60	56
Jackson	196	215	198	57	63	58
Jasper	205	225	212	59	65	60
Jefferson	178	196	182	54	59	56
Johnson	192	211	199	56	61	57
Jones	201	221	208	57	63	58
Keokuk	186	204	191	55	60	56
Kossuth	196	216	200	59	65	60
Lee	184	203	187	57	63	59
Linn	205	225	214	57	63	58
Louisa	194	214	199	56	62	57
Icas	150	165	155	46	51	47
Lyon	201	221	204	61	67	63
Madison	175	193	177	53	58	53
Mahaska	192	211	196	57	62	57
Marion	184	203	188	55	61	56
Marshall	212	233	220	61	67	62
Mills	192	211	195	53	58	54
Mitchell	201	221	203	56	61	57
Monona	189	208	191	56	61	56
Monroe	167	184	170	52	57	54
Montgomery	193	213	195	54	60	56
Muscatine	193	213	198	59	64	60
O'Brien	206	227	208	61	67	62
Osceola	193	212	196	56	61	57
Page	188	207	190	54	60	55
Palo Alto	186	205	193	56	61	57
Plymouth	202	222	208	59	65	61
Pocahontas	191	210	194	55	61	57
Polk	187	205	196	53	58	54
Pottawattamie	198	217	203	55	61	57
Poweshiek	197	217	212	56	61	57
`'nggold	170	187	174	51	56	51
C	201	221	211	57	63	60
cott	204	225	210	62	69	63
ihelby	204	224	208	57	63	59
lioux	208	229	212	63	69	64

Page 8

Manure Management Plan Form

Appendix A8: Iowa Ag Statistics County Corn and Soybean Yield Averages, 2016-2020

(continued)

		Corn			Soybeans	
County	5-yr. avg. yield (bu/ac)	5-yr. ave. yield + 10% (bu/ac)	Avg. yield of 4 highest (bu/ac)	5-yr. avg. yield (bu/ac)	5-yr. ave. yield + 10% (bu/ac)	Avg. yield of 4 highest (bu/ac)
Story	189	207	198	54	59	55
Tama	198	218	215	58	64	60
Taylor	164	180	166	51	56	52
Union	167	184	172	51	56	52
Van Buren	165	181	174	49	54	52
Wapeilo	175	192	180	54	59	56
Warren	171	188	175	51	57	52
Washington	202	222	207	57	63	58
Wayne	159	175	167	49	54	50
Webster	193	212	197	53	59	54
Winnebago	199	219	204	58	63	59
Winneshiek	198	217	202	55	60	55
Noodbury	207	227	210	58	64	59
Vorth	195	214	198	55	60	56
Nright	194	214	198	56	61	56



Manure can supply nutrients required Nutrients in Automal Manure how the ratio of nutrients in manure term impacts on crop nutrient supply should consider short-term and long-Good manure nurrient management removed from soil by crop harvest. under-application and subsequent by crops and replenish nutrients consider not only what is needed and reduces potential for over- or for the crop to be grown but also ensures adequate nutrient supply Since manure contains multiple could affect soil test levels. This buildup or depletion in the soil. nutrients, applications should ind soil resources.

IOWA STATE UNIVERSITY Extension and Outreach

manure types. Nutrient analyses often ed from loads during land application. emptied or manure is stockpiled, and Therefore, collecting multiple manure 54 lb P2O5/1,000 gal, and K from 23 larger range can be found with other also among multiple samples collectto 48 lb K2O/1,000 gal. A similar or vary greatly as storage facilities are of analysis results will improve use samples and maintaining a history of manure nutrients. Manure has characteristics that make organic and inorganic nutrient forms, concentration requiring large application volumes. Since manure nutrient nutrient management different and or solid, and relatively low nutrient sampling and laboratory analysis are nutrient concentrations are provided sometimes more complicated than variation in nutrient concentration and forms; variation in dry matter composition can vary significantly. always needed, while with fertilizer and resultant handling as a liquid fertilizer. These include a mix of at a guaranteed analysis.

rates and equating to crop fertilization For determining manure application basis in Ib per ton or Ib per 1,000 gal 42O based on an as-received or wet publication to give detailed manure manure analyses give N, P₂O₅, and units. It is beyond the scope of this requirements, it is most helpful if sampling and laboratory analysis

PMR 1003 Revised May 2016

Using Manuar Nutrients for Carp Production

species; dietary options; animal genet-

The manure nutrient concentration varies considerably between animal

collection, bedding, storage, handling, ics; animal performance; production

and agitation for land application. Use of average or "book" nutrient

values can be helpful for designing

a new facility and creating manure management plans but is not very

management and facility type; and

dissolves in water and rapidly changes nitrate by soil microorganisms. Mono-100 percent crop-available nutrients. ammonium is further transformed to highly soluble in water and dissolve orthophosphate and K ions are taken up by plants. Because all K contained For example, anhydrous ammonia to ammonium, urea hydrolyzes to ammonum within a few days, and diammonium phosphate (DAP) are to ammonium and orthophosphate. manure K is readily crop available in ammonium phosphate (MAP) and Potassium chloride (KCl, potash), (K*) and chloride (Cl⁻) ions. Both in manure is in the K⁺ ionic form, dissolves in water to potassium all manure sources.

sources, production systems, bedding, For manure N and P, there is usually materials that varies among manure storage, and handling. This variety a mix of organic and inorganic in forms of N and P in manure

organic N varies considerably with the cluded manure sampling and analysis contributes to greater uncertainty in example, by on-farm research that in-The fraction of total N as ammonium manure nutrient management commanure source. This was shown, for that is easily mineralized after applicainorganic (mainly ammonium) and anaerobic lagoons, 65 to 100 percent (average 84 percent) for liquid swine (average 20 percent) for solid poultry concentration and organic-N fraction N was almost 100 percent for swine crop available and almost comparable from swine and poultry operations. manure from under-building pits or pared with fertilizers. The ratio of swine manure is considered "highly" and greater (and tougher to degrade) manure from the liquid portion of storage tanks, and 10 to 40 percent tion to soil explain why N in liquid lower ammonium-N concentrations to fertilizer N. Other manures have manure. The large ammonium-N



to these units. See the ISU Extension methods to estimate manure nutrient listed on page 7. If manure analyses be found in the extension matenals are provided from the laboratory in other units, they must be converted are of interest or needed for planning Midwest Plan Service bulletins listed purposes, those can be found in the manure average nutrient values or concentrations based on excretion appropriate conversion factors. If manure sampling publication for recommendations. Those can on page 7.

Manute Nutrient Availability Nutrient management guidelines Sale Cuthes

recent sampling across swine finishing facilities found a range in total N from

production facilities. For example, a

manure nutrient supply or applica-

helpful in determining specific

tion rates due to wide variation in

nutrient concentrations between

32 to 79 lb N/1,000 gal, P from 17 to

availability" when suggesting manure present or ready for immediate use, or not consistent. Available is defined as meaning of "availability" for manure present in such chemical or physical nutrients often is not clear or its use be used by plants immediately upon typically applied to fertilizers because form as to be usable (as by a plant). take up. The term "available" is not inorganic fertilizers contain basically converted to a form that plants can use the words "manure nutrient the term "available" in describing applications to supply nutrients most include chemical forms that converted upon application to soil. According to this definition, most portions are in forms that cannot application to soil and have to be needed by crops. However, the plants can take up or are quickly manure nutrients is that some The main reasoning for using

Using Manue Nutrients for Gop Production

for manure N and P can be, and often similarly useful test does not exist for (derived both from feed and mineral P. Therefore, the availability estimate and calcium phosphate compounds applied to soil. The rest is organic P, and reaction in soil. Testing manure N can be a way of estimating immediately available N. Unfortunately, a in swine manure is orthophosphate supplements added to rations) that are soluble or dissolve quickly once and feed materials. Considerable P which varies greatly in complexity for ammonium-N or water-soluble is, less than 100 percent of total N organic materials due to bedding and P

nutrients in both fertilizer and manure Also, these nutrients can be converted might be lost and became unavailable for short or long periods of time into retention by soil mineral constituents long supply of nutrients. Significant ple, N can be lost through processes to crops after application. For examthrough erosion and surface runoff forms not usable by plants through for P. Nutrient loss issues are not as There is a clear difference between such as leaching, volatilization, or denitrification while P can be lost amounts of plant usable forms of processes such as immobilization lowa soils as long as there is little pertinent for P and K as for N in crop availability of nutrients in fertilizer or manure and season-Manue Nucien Supply soil erosion and surface runoff. to organic materials for N and

to increased uncertainty with manure difficult to manage with manure than These supply issues can be important affect nutrient supply and contribute applied nutrient sources but are more history, and calibration of application achieved. Due to material characteris-The immediate or long-term fate of be similar for manure and fertilizer. nutrient concentration, application with fertilizer. With careful manure distribution uncertainties affect all management. Application rate and sampling, pre-application nutrient analysis, study of nutrient analysis application rate variability often is rate, and application distribution plant usable nurrients in soil can nutrient application rates can be variability, field distribution and equipment, reasonable manure tics, and sampling and analysis greater for dry manure sources. However, variation in manure

with N, and crop deficiency symptoms response to P and K is much less than for N, P, and K, although typically are lowa soils have optimum or higher P and yield loss resulting from nutrient tion where N supply is critical, many of greater concern with N. There are and K test levels where need for and usually is applied for com producseveral reasons, including manure supply problems are more obvious for N.

ent availability estimates. Instead, they usually are not included in crop nutrirate, and distribution uncertainties Manure nutrient loss, application

are handled by suggested managemen lines are consistent in this regard and, commonly used fertilizers. The guideply issues are handled in the best way ment, in many instances supply issues are as, or more, critical than estimates first crop after application or beyond, values provided correlate to those for It is important to understand that for lines in this publication assume supavailabilities do vary between states and regions. In this publication, use plant uptake (with no losses) by the successful manure nutrient managepractices. Not all published guidetherefore, suggested crop nutrient possible as is done with ferulizers. of "availability" refers to manure nutrients potentially available for and percent nutrient availability of nurrient availability.

available tools to determine initial soil nutrient levels and adjust application Improving crop nutrient supply with standing the issues related to manure benefits and risks related to managebased on response trial clata (such as timing and placement that influence These tools include commonly used and tools to help determine need for potential losses. Additionally, use of estimates of N application rate need rates can help provide for adequate manure can be achieved by underment practices such as application season-long nutrient supply when nutrient analysis, application rate, either manure or feruilizer is used. the Corn Nitrogen Rate Calculator) pre-plant soil testing for P and K, application distribution, and the

Using Manute Nutrients for Craft Pruduction

additional N after planting com such as the late-spring soil nitrate test and in-season crop sensing for N stress.

portion of the needed fertilization will the full crop nutrient requirement, or

An additional consideration is what be supplied from manure—to meet is an important consideration because

a partial requirement from manure

and a manure rate to supply the most other nutrients. Also, manure applica-

deficient nutrient can over-supply

manure contains multiple nutnents

analysis; nutrient crop availability; and tion rate for N, P, K, or other deficient ommendations for crops are provided rates, the following information is required: needed crop nutrient fertiliza-Once the needed nutrient application Massatra Nerisican Application in other lowa State University Extenmethod of application. Nutrient recrate is determined, the manure rate To determine manure application repeated here (see list on page 7). to supply crop available nutrients is calculated based on the specific nutrients; manure type; nutrient sion publications and are not manure source being used. Karachister and as house

Table 1 are derived from research trials availability are provided to account for and inorganic N and P forms, bedding and analysis variation, and application variation in the proportion of organic information was taken from research test levels. See the footnote in Table 1 values based on manure with similar able estimate. The ranges in nutrient for further information on variability characteristics can provide a reasontype and amount, manure sampling conducted in lowa. However, when local research is lacking, applicable crop availability estimates listed in nurc sources not listed in the table, importance at different P and K soil conducted in other states. For ma-Many of the manure N, P, and K in manure nutrient availability. Availability Values MARINE NULFICER and the remaining from fertilizer. This

tion to meet the least deficient or mosi application can result in under-supply

environmentally restrictive nutrient

of other nutrients.

necessary to appropriately meet all In these cases, use of fertilizers in

nutrient application requirements. addition to manure application is

First-Year Availability Estimates

Manual Care

Table 1. First-year nutrient availability for different animal manure sources.

The state of the Property of the state of th	0	consideration of the second	Potassium.
		Percent of Total Nutrient Applied	
Beef cattle (solid or liquid)	30-50	80-100	00100
Dairy (solid or liquid)	30-50	80-100	001-00
Liquid swine (anaerobic pit)	90-100	90-100	001006
Liquid swine (anaerobic lagoon)	90-1003	90-100 ³	001.00
Poultry (all species)	50-60	50-60 90-100 00 100	001.00

⁵The ranges in P and K availability are provided to account for variation in sampling and analysis, and for needed P and K supply with different Use lower P and K availability values for soils testing in the Very Low and Low soil test interpretation categories, where large yield loss could soil res levels. A small ponion of manure P may not be available immediately after application, but all P is potentially available over time. acid), bedding type and amount, and both sampling and analysis.

occur il insufficient P or K is applied and a reasonable buildup is desirable. Use 100% when manure is applied to maintain soil-rest P and K in the ²Values apply for the lequid portion of swine manure in lagoons, the N and P availability will be less and difficult to estimate with settled solids, Optimum soil test category, when the probability of a yield response is small.

Using Manure Natrients for Cupp Production

Second- and Third-Year Availability Estimates

While manure N may become crop (recalcitrant) and will become pari with bedded systems, not all of the third-year availability may not add manure N will eventually become difficult to degrade organic forms for in manure plans over multiple available over multiple years for some sources. there should not be an expectation that all of the manure N should be accounted years and the first-, second-, or some manure sources, such as of the soil organic matter. For crop available. This happens because some of the N is in up to 100 percent.

Animal manure that has considerable organic material can have some residual-N availability in the second or third year after application. The second-year N application. The second-year N analability sectimate for beef cattle and daity manure is 10 percent,

and 5 percent for the thurd year. Other manures that have similar organic N and bedding could have similar second- and third-year N availability. Manure sources that have low organic N will not have second-year crop available N. These include liquid Systems like wine manure sored in under-building puts and above-ground tanks, and anaerobic lagoons. Poultry manure, since it has some durlow secondyear (O-10 percent) availability and no third-year N availability.

The P and K contained in animal manure are estimated at 100 percent crop available over a long term. Residual effects of P and K not used in the year of application will be reflected in soil tests and crop use, just like fertilizer P and K applied for one year or for multiple years.



The estimates for manure N availabiloften are difficult to predict accurately and, therefore, it is important to make some N fertilizers such as anhydrous ammonia, urea, and urea-ammonium from applied manure and for manure urea, uric acid, or other compounds is left on the soil surface, losses may and amount of volatile loss, such as N remaining in soil after application, or after application. Losses are from occur until N is moved into the soil Volatile losses at or after application nitrate (UAN) solutions. If manure temperature, humidity, rainfall, soil multiply the applied manure N rate tillage. Many factors affect the rate an adjustment for volatile N losses Lable 2 do not account for N losses However, losses can be significant during storage and handling (time being applied. To estimate manure convert to ammonium. These are similar losses that can occur from with rainfall or incorporated with time period from sampling to land potential volatile N losses during various volatile N compounds in moisture, soil pH, surface residue analysis) and assume a reasonable ammonia that is produced when cover, and days to incorporation. manure, such as ammonia, and management planning purposes. losses. The correction factors in Values given in Table 2 provide from excretion to sampling for application so that the manure analysis represents the manure Nikingen Volaridization guidance on potential volatile ity in Table 1 do not consider Adjusting for Manuer

Using Manuer Nursents for Gop Production

Table 2. Correction factors to account for N volatilization losses during and after land application of animal manure.¹

Application Method	Incorporation	Volatilization Correction Factor ²
Urrect injection	-	0.98-1 00
Broadcast (liquid/solid)	lmmediate incorporation	0.05-00
Broadcast (liquid)	No incorporation	
Broadcast (solid)	No incorporation	26.0-C1.0 28 0-07 0
Irrigation No incorport	No incorporation	24.000

Autopost trimi motowes, rean service MWPS-Lik, Thind Edition. Nitrogen losses during and within four days of application. ²Multiply the manure total N rate applied times the volatification correction factor to determine the portion of total manure N remaining.

application also allows for nitrification crop season. This is more important for N in manures with high organic manure and nutrient loss from soil. The time of application influences Fall applications allow more time available for plant uptake the next organic N mineralization with fall nutrient availability and potential systems. Iowa research has shown manure to mineralize so they are that fall versus springume P and agronomic issue for fertilizers or for organic N and P portions of matter content, such as bedded manure. The increased time for K application usually is not an of Application

important issue for manure with large liquid swine manure. Coarse-textured ing or denitrification with excessively ammonium-N concentration, such as wet spring conditions. This is a more important issue for manure with high potential nitrate loss through leachsoils, with high permeability, are the losses. Manure applied in the spring Fine- and moderately fine-textured of ammonium and therefore more most likely to have leaching losses. soils, prone to excess wetness, are mineralization before crop uptake. in cold springs. With manure that most likely to have denitrification Delayed mineralization can be an organic matter content, especially has less time for organic N and P



y the appropriate correction factor.

contains a large portion of N as ammonium, spring application allows for better timing of mirification to nitrate and subsequent crop use, and less chance of N loss.

As a general rule, do not apply manure in the fall unless the soil temperature is 50° F and cooling at the four-inch soil depth. This will slow the mineralization and mirfication processes and is an especially important consideration for manure containing a large portion of N as ammonium.

Broadcasting manure onto frozen, snow-covered, water-saturated soils increases the potential for nutrient losses with rainfall or snowmelt runoff to surface water systems. If manure must be applied in these conditions, it should be applied on relatively flat land, slopes less than 5 percent, and wall away from Streams and watural Resources Department of Natural Resources rules on setback distances).

Using Manure Natrients for Carp Preduction

determined from appropriate extension publications and Web-based tools listed Note: The N, P, and K fertilization requirements in these examples are Example Calculation of Manue Application Rates at the right.

Manure source, liquid swine manure, finishing under-building pit L'Annple 1

Manure source: solid layer manure.

Frederingele 2

Intended crop; corm-suybean rotation, Manure analysis: 72 lb Nton, 69 lb P₃O₄/ton, 54 lb K₂O/ton. Manure analysis: 40 lb N/1,000 gal, 25 lb P2Oy/1.000 gal, 35 lb K2O/1.000 gal.

Intended crop: corn in a corn-soyhean rotafion

Soil tests: 19 ppm Bray P-1 (Optimum) 105 ppm Ammonium Acetate K (Optimum).

Manure rate: based on P requirement for

the crop rotation at 120 lb P2Os/acre.

Manure application: late fall, moorpo-

rated after four days.

120 ppm Ammonum Acciate K (Low).

Soll tests: 18 ppm Bray P-1 (Optimum)

maintain the Optimum soil test category 200 bu/acte civin yield: 75 lb P₁Oylacre determining nutrient rates needed to Cmp yield and P and K removal for and 60 lb K₂O removal

Manure rater based on corn N Jertilization Manure upplication, injected late [all requirement at 125 lb NAUTE.

Manure nutrient availability 100 percent for N. P. and K. Manure N volaritzation currection factor 0.98

Manure rate: 125 lb Nacre + (40 lb N/ Manure available P and K nutrients 1.000 gai × 0.98) = 3.200 gaVacre.

3.200 gal/acre × (35 lb K2O/L000 gal × 1,000 gal × 1.00) = 80 lb P₂O₄/acre; and applied: 1.200 galacre × (25 lb P₃O₄/ 1.00) = 112 lb K₃O/acre.

additional P and K will need to be applied manure are adequate for P (slightly more supply more than needed K. The extra and should be accounted for. However, than expected corn removal) and will P and K can be used by the next crop Phosphorus and K applied with the

for the following soybean crop.

CROP 3073 Nitrogen use in Iowa Additional flesomory Crop Production PM 1688 A General Guide for **Crop Nutrient and Limestone** Recommendations in Iowa PM 287 Take a Good Sample to Help Make Good Decisions

for Regional Nitrogen Rate Guidelines PM 2015 Concepts and Rationale for Com

Recommendations for Corn in Iowa PM 1714 Nitrogen Fertilizer

PM 2026 Sensing Nitrogen Stress in Com

PM 1584 Cornstalk Testing to Evaluate PM 1588 How to Sample Manure Nitrogen Management

Manure N volatilization correction factor

0.80

Manure rate: 120 lb P2Os/acre + (69 lb

P₂O₅/tun × 1 00) = 1.7 ton/acre.

Manure nutrient availability: 35 percent

for N. 100 percent for P and K.

A3769 Recommended Methods of Manure Analysis (University of for Nutrient Analysis

MWPS-18-S1 Manure Characteristics: Section 1 (Midwest Plan Service)

Wisconsin)

applied: [7 ton/acre × (72 lb N/ton × 0.60 × 0.80) = 60 lb N/acre, and 1.7 ton/acre × (54 lb K/20ton × 1.00)

Manure available N and K nutrients

MWPS-18 Livestock Waste Facilities Handbook, Third Edition (Midwest Plan Service)

Low soll test category: 130 lb N/acre and

172 lb K₂O/acre.

for the corn and soybean crops with a

Corn N fenilization need and K needed

= 92 lb KyO/acre.

additional 70 fb tentlizer N/acre (130 lb N/acre - 60 lb N/acre); and applied K is

manure is not adequate for N, need

Crop available N and K applied with

not adequate for the corn and soybean crops, need additional 80 lb K₂O/acre (172 - 92 lb K₂O/acre) from ferblizer.

http://cmc.zgron.izstate.cdu/ Com Nitrogen Rate Calculator

Using Manuae Nutrients for Crop Production

in animal manure as you would Carefully manage the nutrients Summary

Have representative manure samples manage ferulizer.

P, and K. For additional information on N composition, samples can be analyzed for ammonium. Maintain moisture (dry matter) and total N, samples should be analyzed for analyzed to determine nutrient concentration. At a minimum, a manure analysis history for production facilities.

availability of manure N, P, and K. Set the manure application rate according to crop fertilization requirements and for the crop

Adjust manure rates for estimated N volatilization.

ferulization requirements and field For manure application rates,

crops, which is especially important Consider the nutrient needs of crop rotations rather than just individual for P and K management.

reviewed by three independent

Expert This publication was peer-

Allocate manure to fields based on soil tests and crops to be grown.

for manure sources that have a large ture is 50° F and cooling, especially Fall applications of manure should not be made until the soil temperaportion of N as ammonium.

covered, frozen, or water-saturated sloping ground to reduce risk of Do not apply manure to snownutrient loss and water quality impairment.

opportunity provider and employer.

The U.S. Department of Agriculture (USDA) prohibits discrimination in all its programs and activities on the basis of race, color, national origin, age, disability and where applicable, sex, mariat issue, familial satus, who require alternative means for communication of program information (Brallik, large print, audioupe, etc.) thould contact USDA's TARGET Center at 202-710-2600 (voice and TDD). To file a complaint of discrimination, write to USDA, Director, Office of Civil Righus, 1400 Independence Avenue SW, Wahilngton, DC 20230-9410, or call 800-795-3272 (voice) or 202-720-6382 (TDD), USDA is an equal parental status, religion, sexual orientation, genetic information, political beitefs, reprisal, or because all or part of an individuals income is derived from any public assistance program. (Not all prohibited bases apply to all programs.) Persons with disabili reviewers using a double-blind process. and justice for all

Acts of May 8 and June 30, 1914 in cooperation with the U.S. Department of Agriculture. Cathann A. Krest, director, Cooperative Extension Service, Iowa Saste University of Science and Technology, Ames, Iowa issued in furtherance of Cooperative Extension work







consider the crop N, P, and K

Prepared by John E. Sawyer and Antonio P.

Mallarino, professors of agronomy and

extension soil fertility specialists,

Iowa State University

P-Index ratings, but do not exceed the crop N feralization need

<u>CHECKLIST – NEW CONSTRUCTION FEEDING OPERATIONS</u> <u>Matrix & Nonmatrix</u> <u>Schiller Site</u> Sec.3 T-89-N R-22-W

__ok__ 1) Check flood planes

____no___ 2) Does it need a subdivision waiver or subdivided (check with Planning and Zoning)

___yes___ 3) Are all the residences property listed

__ok__ 4) Is there proper distances for the well & sewer system. Also distance of right of way

__ok__ 5) Check to see if site location is within a county Drainage District. If site sits on county tile North edge of DD 37-

___yes___6) Are all the distances right for the points taken or if they missed something and it changes the points (440 is minimum)

1875' from residence (Matrix) 1250' from residence (Non Matrix) Passing score 440 / 53.38 / 67.75 / 101.13

Scored

470 / 106.25 / 149.5 / 214.25

124 Date 🔗 /24 /2021

Dan Tilkes Franklin County Environmental Health Where upon Board Member <u>McClellan</u> moved that the following resolution be adopted:

RESOLUTION #2020-05

POLICY FOR CHAPTER 459 PUBLIC COMMENT AND PUBLIC HEARING

WHEREAS, the Hardin County Board of Supervisors has re-adopted a construction evaluation resolution relating to the construction of a confinement feeding operation structure; and

WHEREAS, counties that have adopted or re-adopted a construction evaluation resolution can submit to the Department of Natural Resources (DNR) an adopted recommendation to approve or disapprove a construction permit application regarding a proposed confinement feeding operation structure; and

WHEREAS, Iowa Code 459.304(2)(a) provides that "the board *shall* provide for comment" on a construction application, and Iowa Code 459.304(2)(b) provides that "the board *may* hold a public hearing", and Iowa Code 459.304(2)(a)(2)(f) provides that the board has authority to set "the procedures for providing public comments to the board"; and

WHEREAS, Iowa Code 459.304(3)(b) provides that if the board has adopted a construction evaluation resolution, the board must conduct an evaluation using the master matrix; and "The board's recommendation *may* be based on the master matrix or *may* be based on comments under this section regardless of the results of the master matrix"; and

WHEREAS, Iowa Code 459.304(5)(b) provided that if the board's disapproval of an application is based on the matrix, the Iowa DNR's review based on the matrix shall prevail, and Iowa Code 459.304(5)(b) provides that if the board's disapproval of an application is based on something other than the matrix, the Iowa DNR will consider any timely comments that relate to requirements of Iowa Code 459; and

WHEREAS, the Board desires to establish procedures for efficiently receiving and effectively utilizing public comments;

NOW, THEREFORE, BE IT RESOLVED BY THE BOARD OF SUPERVISORS OF HARDIN COUNTY that the Board of Supervisors hereby adopts the attached policy and procedures for public comment and public hearing, which are incorporated herein by this reference, relative to applications under Iowa Code Chapter 459.

Chair, Board of Supervisors

Date: 01/22/2020

ATREST: County Auditor

Date: 01/22/2020

n, set.

HARDIN COUNTY BOARD OF SUPERVISORS POLICY FOR CHAPTER 459 PUBLIC COMMENT AND PUBLIC HEARING

POLICY STATEMENT

The Board has adopted a construction evaluation resolution. By law the Board has the right to submit comment to the Iowa DNR on construction applications. By law the people have the right to submit comment to the Board under procedures adopted by the Board. While the Board is not obliged to do so, by law the Board can extend to the public the privilege of public hearing. The Board supports local involvement in government and elects to hold public hearings, but also encourages the public to contact Board members on this and any issue. The following procedures for public comment and public hearing are intended to afford the public an opportunity to bring to the attention of the Board, in an orderly and civil manner, information appropriate for consideration under the law.

PROCEDURES FOR PUBLIC HEARING

The public hearing is the public's opportunity to address the Board with pertinent information and argument for or against a construction application. The public should not expect the Board to engage in debate. The public hearing is the chance for local officials to hear directly from their constituents. The manner of receiving public comment at a public hearing shall be at the discretion of the Board Chair. Failure to comply with these procedures will result in sanctions.

PROCEDURES FOR PUBLIC COMMENT

Any member of the public can submit written comment to the Board under the following procedures. Any written comment that does not conform to these procedures will not be considered by the Board and will not be part of the record submitted to the Iowa Department of Natural Resources.

- 1. Written comment shall be received by the Board Chair at or before the time of holding a public hearing held under Chapter 459.304.
- 2. All written comments shall clearly and expressly state whether the comment is for or against approval of the construction application.
- 3. Written comments shall be limited to one per person and include the person's name and address.
- **4.** All written comments shall clearly and expressly identify the statutory provision(s) of lowa Code or the lowa Administrative Code that form(s) the basis for or against the application.